

cement! sugar! refractories! power!

### Dated: 15/11/2023

To,

The Director, Ministry of Environment Forest & Climate Change Govt. of India, Integrated Regional Office, Guwahati, Assam.

Subject:Submission of Six-Monthly Compliance Report of the condition of environmentclearance of New Umrangshu Lime Stone Mines at Jamunanagar, Umrangshu, Dist. DimaHasao, Assam by M/S Calcom Cement India Ltd.

Dear Sir,

With reference to the stipulations of Environment Clearance, please find enclosed herewith the Six-Monthly Compliance report for the period of 1<sup>st</sup> April 2023 to 30th September 2023 for CCIL Mines, Umrongso. The compliance report will be uploaded in our company website <u>www.dalmiabharat.com</u> within 15 days.

Kindly acknowledge the receipt of the same.

Thanking you,

For Calcom Cement India Limited. (MINES)

(Authorized Signatory)

CC to:

1) The Regional Executive Engineer, Regional Office, Silchar, Pollution Control Board, Assam.

- The Zonal Officer Central Pollution Control Board, Shillong, Meghalaya-793 014.
- 3) SEIAA Guwahati

#### Calcom Cement India Limited

Subsidiary of Dalmia Cement (Bharat) Limited 16 Kilo, Jamuna Nagar, Post Office Umrongso, District Dimahasao (N.C. Hills) - 788 931, Assam, India T +91 361 7156 700 Toll Free 1800 2020 W www.dalmiacement.com CIN: U26942AS2004PLC007538 Registered Office: 3rd & 4th Floor, Anil Plaza-II, ABC, G.S. Road, Guwahati 781 005, Assam, India A Dalmia Bharat Group company, www.dalmiabharat.com



# Calcom Cement India Ltd.

# Environmental Clearance - Half Yearly Compliance Report (April 23- September 23) Ref: Environment Clearance No. J-11015/202/2011-IA.II(M), dated 11<sup>th</sup> June 2020. New Umrangshu Lime Stone Mine at Village-New Umrangshu, Tehsil Umrangshu Dist. Dima Hasao (North Cachar Hills) Assam by M/S Calcom Cement India Ltd.

	Conditions	Compliance Status
Α	Specific Conditions	
(i)	An amount of Rs. 251.04 Lakhs allocated for the CER shall be spent within 3 years for the activities such as hospital infrastructures, school infrastructure, village roads, ODF programme, rain water harvesting, and other concerns raised during the public hearing.	For this Financial year under CER, the proposal is construction of Village Road – 5 Km stretch from 19 kilo to Hanjanglangso, Bamboo plantation, smart classes, construction of a community hall, construction of boundary wall, with approx. Rs 84.35 Lakh expenses. Out of this, 40.56 Lakh was incurred in completing Bamboo plantation, beautification of smart school.
		Till date since beginning of the mines, an amount of Rs.198.88 Lakh expenses incurred for the various CER programmes against the planned Rs 251 Lakh.
		CER activities with expenses attached as Annexure- 1.
(ii)	Green belt shall be developed with a total of 490890 saplings with a fund allocation of Rs. 6 Crs. At the conceptual stage, out of the total lease area	Greenbelt/Plantation done till date in and around mining lease area is given below and photos of the same is attached herewith as <b>Annexure-2</b> :
	i.e. 417.50 ha, about 327.26 ha area shall be covered under greenbelt and plantation (including 204.08 ha on mined out benches, 55.0 ha area	Afforestation within lease area saplings (1.04 Ha)
	around office and crusher area and 72.0 ha area on dump area). Green belt shall be developed all along	(Ha/ No. of Plants) with 86% of survival rate.
	the haul roads, around the mine pit, periphery of the mining lease area, etc. Plantation shall be done on mines out benches, waste dump area, around	Afforestation outside ML 88% of survival
	mine office & crusher area. Plantation will be done at @1500 plant/ha. The trees shall be planted at suitable grid spacing to encourage proper growth	(Ha/ No. of plants) rate.
	and species shall be planted according to CPCB	



	guidelines such as Embolic Officinalis (Amla), Acacia catechu (Kher), Terminalia arjuna (Arjun), Albizziao doratissima (Chichwa), Anthocephalus cadamba (Kadam), Ficusreligiosa (pipal), Aeglemarmelos (Bel), Madhuca indica (Mahua), Terminalia tementosa (Saja), Anogeissuslati folia (Dhaora), Dalbergia sisso (Sisam) etc.	We have planted total no of saplings is 5125 over 2.06 Ha within and around mining lease area as of September 23.
(3)	Garland drain of adequate cross section shall be made all along the quarry area measures shall be taken to avoid the erosion and contamination of the surrounding area.	Garland drain has been constructed in the southwestern part of mines area near by Culvert -1 as per the mining plan. Photo attached as an <b>Annexure-3</b> .
(4)	Controlled blasting shall be carried using the NONELs and fly rock control measures.	Controlled blasting is being conducted as per requirement of the material using NONELs.
(5)	In pursuant to ministry OM No 22-32/2018 -IA.III dated 16.01.2020 to comply with the direction made by Hon'ble Supreme Court on 8.01.2020 in W.P (Civil) NO 114/2014 in the matter Common Causes vs Union of India, the mining lease holder shall after ceasing mining operations, undertake regrassing the mining area and any other area which may have been disturbed due to other mining activities and restore the land to a condition which is fit for growth of fodder, flora, fauna etc.	Noted and it is the process under the progressive mine planning wherever is applicable and will be completed before the final closure of the mines.
B	Standard Conditions	
(I) (1)	Statutory Compliance This environmental clearance (EC) is subjected to orders/judgment of Hon'ble Supreme Court of India, Hon'ble High Court, Hon'ble NGT and any other Court of Law, Common Cause Conditions as may be applicable.	Noted.
(2)	The project proponent complies with all the statutory requirements and judgement of Hon'ble Supreme Court dated 2 <sup>nd</sup> August 2017 in write petition (Civil) no 114 of 2014 in matter of Common	Noted.



	Causes versus Union of India & OR's before commencing the mining operations.	
(3)	The State Government concerned shall ensure that mining operation shall not be commenced till the entire compensation levied, if any, for illegal mining paid by the project Proponent through their respective Department of mining & Geology in strict compliance of Judgment of Hon'ble Supreme Court dated 2 <sup>nd</sup> August, 2017 in Writ Petition (Civil) No 114 of 2014 in matter of common causes verses union of India & OR's.	There was no compensation levied through the Dept. of Geology and Mining or any other statutory bodies and hence not applicable as per the condition.
(4)	This environment clearance shall become operational only after receiving former NBWL clearance from MOEF&CC subsequent to the recommendations of the standing committee of national board for Wildlife, if applicable to the Project.	The entire mining lease area is under unclassified forest land and accordingly, we have obtained the forest clearance, hence it is not applicable as per the condition.
(5)	This environmental clearance shall become operational only after receiving formal forest clearance (FC) under the provision of Forest Conservation Act, 1980, if applicable to the Project.	We have obtained Forest Clearance vide Letter No FG27/Nodal/proposal/Calcom cement Part II.and is attached herewith as <b>Annexure-4</b> .
(6)	Project Proponent (PP) shall obtain Consent to Operate after grant of EC and effectively implement all the condition stipulated therein. The mining activities shall not commence prior to obtaining Consent to Establish / Consent to Operate from the Concerned State Pollution Control Board/ Committee.	We have obtained both CTE & CTO as per conditions and are attached herewith as an <b>Annexure-5</b> .
(7)	The PP shall adhere to the provision of the Mines Act, 1952, Mines and Mineral (Development & Regulation), Act 2015 and rules & regulations made there under. PP Shall adhere to various circular issued by Directorate General Mines Safety (DGMS) and Indian Bureau of Mines from time to time.	We are being responsible corporate are adhered to the Mines Act, 1952, Mines and Mineral (Development & Regulation), Act 2015 and rules & regulations made there under and always work in compliance.



(8)	The project Proponent shall obtain Consent from all the Concerned land owners, before start of mining operations, as per the provision of MMDR Act, 1957 and rules made there under in respect of lands which are not owned by it.	There was no private land involved in the mining lease area and hence it is not applicable as per condition.
(9)	The Project Proponent shall follow the mitigation measures provided in MoEFCC' s Office Memorandum No. Z-11013/57/2014-IA. II (M), dated 29 <sup>th</sup> October 2014, titled "Impact of mining activities on Habitations-Issues related to the mining Projects wherein Habitations and villages are the part of mine lease areas or Habitations and villages are surrounded by the mine lease area".	There was no habitation and a village up to 3 kms range from the mining lease area. Hence, its condition is not applicable.
(10)	The Project Proponent Shall obtain necessary prior permission of the competent authorities for drawl of requisite quantity of surface water and from CGWA for withdrawal of ground water for the project.	There is no ground water withdrawal as per mining plan. We are collecting the rain water, storing it in sump located bottom portion of mines and will reuse it for the dust suppression.
(11)	A copy of EC letter will be marked to concerned Panchayat / local NGO etc. if any, from whom suggestion / representation has been received while processing the proposal.	Complied.
(12)	State Pollution Control Board / Committee shall be responsible for display of this EC letter at its regional office, District Industries Centre and Collector's office/Tehsildar office for 30 days.	Complied.
(13)	The Project Authorities should widely advertise about the grant of this EC letter by printing the same in at least two local newspapers, one of which shall be in vernacular language of the concerned area. The advertisement shall be done within 7 days of the issue of the clearance letter mentioning that the instant project has been accorded EC and copy of the EC letter is available with the State Pollution Control Board/Committee and website of the Ministry of Environment, Forest and Climate	Complied and attached as an <b>Annexure-6</b> .



(14)	Change ( <u>www.parivesh.nic.in</u> ). A copy of the advertisement may be forwarded to the concerned MoEFCC Regional Office for compliance and record. The Project Proponent shall inform the MoEFCC for any change in ownership of the mining lease. In case there is any changes in ownership or mining lease is transferred then mining operation shall only be carried out after transfer of EC as per provision of the para 11 of EIA Notification, 2006 as amended from time to time.	Noted.
 (1)	Air quality monitoring and preservation The Project Proponent shall install a minimum of 3 (three) online Ambient Air Quality Monitoring Stations with 1 (one) in upwind and 2 (two) in downwind direction based on long term climatological data about wind direction such that an angle of 120 <sup>0</sup> is made between the monitoring locations to monitor critical parameters, relevant for mining operations of air pollution viz PM10, PM 2.5, NO <sub>2</sub> , CO and SO <sub>2</sub> etc. as per the methodology mentioned in NAAQS notification No. B-290 16/20/90/PCI/I, dated 18.11.2009 covering the aspects of transportation and use of heavy machinery in the impact zone. The ambient air quality shall also be monitored at prominent places like office building, canteen etc. as per the site condition to ascertain the exposure characteristics at specific places. The above data shall be digitally displayed within 03 months in front of the main gate of the Mines site.	We have installed one online Ambient Air Quality Monitoring Stations AAQMS in Southern part of the lease area presently and as per guidance another 2 stations will be installed at 120° between the monitoring locations as the mines progresses. Apart from this we are monitoring quarterly the air quality at 4 locations as mentioned below – 1.Near Vie point 2.Near Culvert-1 3.Near Culvert-2 4.Near weighbridge. The ambient air Monitoring reports for the previous quarter is attached herewith as an <b>Annexure-7</b> .
(2)	Effective safeguard measures for prevention of dust generation and subsequent suppression (like regular water sprinkling, metalled road construction etc.) shall be carried out in area prone to air pollution wherein high level of PM10 and PM2.5 are evident such as haul road, loading and	We have two water tankers of each 10KL capacity are used dust suppression on the haul road. Haul roads are constructed with aggregate material and properly levelled with material so that there is no dust generation while transportation. Apart from this we are spraying the ware over the muck pile to arrest the dust while loading.



(3)	unloading point and transfer points. The fugitive dust emission from all source shall be regularly controlled by installation of required equipment's/ machineries and preventive maintenance. Use of suitable water-soluble chemical dust	With our existing dust suppression system all the
	suppressing agents may be explored for better effectiveness of dust control system. It shall be ensured that air pollution level conform to the standards prescribed by the MoEFCC/ Central pollution Control Board.	parameters are well within permissible limits and hence there is no requirement of the water-soluble chemical dust suppressing agents
. (1)	Water quality monitoring and preservation	
(1)	In case immediate mining scheme envisages intersection of ground water table, then Environmental Clearance Shall become operational only after receiving formal clearance from CGWA. In case, mining operation involves intersection of ground water table at a later stage, then PP shall ensure that prior approval from GCWA and MoEFCC is in place before such mining operations. The permission for intersection of groundwater table shall essentially be based on detailed hydro- geological study of the area.	In mine planning period there is no intersection of working with ground water table and hence the condition is not applicable.
(2)	Regular monitoring of the flow rate of the Springs and perennial nallahs flowing in and around the mine Lease shall be carried out and records maintain. The natural water bodies and or streams which are flowing in an around the village, should not be disturbed. The water table should be Nurtured so as not to go down below the pre- mining period. In case of any water scarcity in the area, the Project Proponent has to provide water to the villagers for their use. A provision for regular monitoring of water table in open dug wall located in village should be incorporated to ascertain the impact of mining over groundwater table. The report on changes in groundwater level and quality	Our present work is far away from the springs, natural water bodies. We will ensure all the needed control measure to do not disturb natural water and or streams. There is no open dug well groundwater and hence the regular monitoring of water table in open dug wall located in village condition is not applicable.



	shall be submitted on six- monthly basis to the Regional Office of the Ministry, GCWA and State Groundwater Department / State Pollution Control Board.	
(3)	Project Proponent Shall regularly monitor and maintain records w.r.t ground water level and quality in and around the mine lease by establishing a network of existing wells as well as new piezo- meter installations during the mining operation in consultation with Central Ground Water Authority / State Ground Water Department. The report on changes in groundwater level and quality shall be submitted on six-monthly basis to the Regional Office of the Ministry, CGWA and State Groundwater Department / State Pollution Control Board.	As there is no groundwater available, and hence the condition is not applicable.
(4)	The project Proponent Shall undertake regular monitoring of natural water course/ water resource/ Springs and perennial nallahs existing/ flowing in and around the mine lease and maintains its records. The Project Proponent shall undertake regular monitoring of water quality upstream and downstream of water bodies passing within and nearby / adjacent to the mine lease and maintain its records. Sufficient number of gullies shall be provided at appropriate places within the lease for management of water. PP shall carryout regular monitoring w.r.t to pH and included the same in monitoring plan. The parameters to be monitored shall include their water quality vis-a-vis suitability for uses as per CPCB criteria and flow rate. It shall be ensured that no obstruction and/ or alteration be made to water bodies during mining operations without justification and prior approval of MOEFCC. The monitoring of water courses/ bodies existing in lease area shall carried out four times in a year viz. pre- monsoon (April- may), monsoon (August), post	We have hired the consultant for monitoring of the water from the water course/ water resource/ Springs and in and around the mine lease, all the parameters are within permissible limits and reports for the same is attached herewith as <b>Annexure-8</b> .



	monsoon (November) and winter (January) and the record of monitored data may be sent regularly to Ministry of Environment, Forest and Climate Change and its Regional Office, Central Ground Water Authority and Regional Director, Central Ground Water Board, State Pollution Control Board and Central Pollution Control Board clearly showing the trend analysis of six- monthly basis.	
(5)	Quality of polluted water generated from mining operations which include Chemical Oxygen Demand (COD) in Mines run off, acid mine drainage and metal contamination in runoff shall be monitored along with Total Dissolved Solids (TDS), Dissolved Oxygen (DO), pH and Total Suspended Solid (TSS). The monitored data shall be uploaded on the website of the company as well as displayed at the project site in public domain, on a display board, at a suitable location near the main gate of the company. The circular No J- 20012/1/2006- IA. II (M) dated 27.05.2009 issued by Ministry of Environment, Forest and Climate Change may also be referred in this regard.	There is no water discharge from mine and hence the condition is not applicable.
(6)	Project proponent shall plan, develop and implement rainwater harvesting measures on long term basis to augment groundwater resources in the area in consultation with Central Ground Water Board/ State Groundwater Department. A report on amount of water recharged needs to be submitted to Regional Office MOEFCC annually.	We have made a sump at bottom of the mines and apart from this we have constructed the rainwater harvesting pond of 15 Cum. capacity outside the lease area.
(7)	Industrial waste water (workshop and waste water from the mine) should be properly collected and treated so as to conform to the notified standards prescribed from time to time. The standards shall be prescribed through Consent to Operate (CTO) issued by concerned State Pollution Control Board	We have ETP of capacity of 15 cum for the workshop at our plant premises. There is no waste water discharge from mines and hence the condition is not applicable.



		1
	(SPCB). The workshop effluent shall be treated after	
	its initial passage through Oil and grease trap.	
(8)	The water balance water auditing shall be carried	Noted for compliance.
	out and measure for reducing the consumption of	
	water shall be taken up and reported on the	
	regional office of the MOEFCC and State Pollution	
	Control Board/ Committee.	
IV.	Noise and vibration monitoring and prevention	
(1)	The peak particle velocity of 500 m distance or	We are doing the controlled blasting and for each
	within the nearest habitation, whichever is closer	blasting we are monitoring the peak particle
	Shall be monitored periodically as per applicable	velocity by MINIMATE (instantanel) and it is within
	DGMS guidelines.	permissible limits. There is no habitat within 3kms
		range.
(2)	The illumination and sound at night at project sites	We are operating the mines with the new
	disturb the villages in respect of both human and	machineries and proper lighting away from
	animal population. Consequent sleeping disorders	habitation so there is no disturbance to human and
	and stress may affect the health of the villages	animal population. Noise monitoring is being done
	located close to mining operations. Habitation have	quarterly basis and reports for the same is attached
	a right for darkness and minimal noise level at night.	herewith as <b>Annexure-9</b> .
	PPs must ensure that the biological clock of the	
	village is not disturbed, by orienting the floodlights/	
	masks away from the villagers and keeping the	
	noise levels well within the prescribed limit for day/	
	night hours.	
(3)	The Project Proponent shall take measure for	It is complied, Noise monitoring is being done on
	control of noise level below 85 dBA in the work	quarterly basis and reports for the same is attached
	environment. The workers engaged in operations of	herewith as <b>Annexure-9</b> .
	HEMM, etc. should be provided with	
	earplugs/muffs. All personnel including laborers	
	working in dusty area shall be provided with	
	protective respiratory devices along with adequate	
	training, awareness and information on safety and	
	health aspects. The PP shall be held Reigns	
	responsible in case it has been found that worker/	
	· · · · · · · · · · · · · · · · · · ·	



	personals/laborers are working without personal protective equipment.	
V.	Mining plan	
(1)	The project Proponent shall adhere to the working parameters of mining plan which was submitted at the time of EC appraisal within year -wise plan was mentioned for total excavation i.e. quantum of mineral, Waste, overburden, Inter burden and top soil etc. No change on basic mining proposal like mining technology, total excavation, mineral and waste production, Lease area and a scope of working (viz. method of mining, overburden and dump management, OB and dumping mining mineral transportation mode, ultimate depth of mining etc.) shall not be carried out without prior approval of the Ministry of Environment, Forest and Climate Change, which entail adverse environmental impacts, even if it is a part of approved mining plan modified after grant of EC or granted by State Government in the form of Short Term Permit (STP), Quarry license or any other name.	Noted and Mining Operations are being carried out in accordance with the approved mining plan.
(2)	A Project Proponent Shall get the final mine closure plan along with financial assurance approved from Indian Bureau of Mines Department of Mining and Geology as required under the provision of the MMDR Act, 1957 and Rules/ Guidelines made there under. A copy of approved final mine closure plan shall be submitted within 2 months of the approval of the same from the competent authority to the concerned Regional Office of the Ministry of Environment, Forest and Climate Change for record and verification.	Noted and will be adhered at the closing of the mining plan period.



(3)	The land- use of the mine lease area at various stages of mining scheme as well as at the end-of-life shall be governed as per the approved mining plan. The excavation vis-a-vis backfilling in the mine lease area and corresponding afforestation to be raised in the reclaimed area shall be governed as per approved mining plan. PP shall ensure the monitoring and management of rehabilitated area until the vegetation become self- sustaining. The compliance status shall be submitted half-yearly to the MoEFCC and its concerned Regional office.	Noted. Mining operation and reclamation- rehabilitation of mined out area will be carried out in accordance with the approved mining plan.
VI.	Land reclamation	
(1)	The overburden (O.B) generated during the mining operations shall be stacked at earmarked OB dump site(s) only and it should not be kept active for a long period of time. The physical parameters of the overburden dumps like height, width and angle of slope shall be governed as per the approved Mining Plan as per the guidelines/ circulars issued by D.G.M.S w.r.t safety in mining operations shall be strictly adhered to maintain the stability of top soil/ over burden dumps. The topsoil shall be used for land reclamation and plantation.	As per mining plan only overburden (O.B) generated during the mining operations is being stacked at earmarked site(s). The dump will be reclaimed as per mining plan. The physical parameters of the overburden dumps like height, width and angle of slope are maintained as per the approved Mining Plan as per the guidelines/circulars issued by D.G.M.S.
(2)	The reject/waste generated during the mining operations shall be stacked at earmarked waste dump sites only. The physical parameter of the waste dumps like height width and slow and angle of slope shall be governed as per the approved Mining Plan as per the guidelines/circulars issued by DGMS w.r.t safety in mining operations shall be strictly adhered to maintain the stability of waste dumps.	As per mining plan only overburden (O.B) generated during the mining operations is being stacked at earmarked site(s). The dump will be reclaimed as per approved mining plan. The physical parameters of the overburden dumps like height, width and angle of slope are maintained as per the approved Mining Plan as per the guidelines/circulars issued by D.G.M.S.
(3)	The reclamation of waste dump site shall be done in scientific manner as per the approved mining plan cum progressive mine closure plan.	Reclamation is being done as per approved mining plan.



(4)	The slope of dumps shall be vegetated in scientific manner with suitable native species to maintain the slope stability, prevent erosion and surface run off. The selection of local species regulates local climate parameters and help in adaptation of plant species in the microclimate. The gullies formed on slopes should be adequately taken care of as it impacts the overall stability of dumps. The dump mass should be consolidated with the help of dozer/ compactors thereby ensuring proper filling/ leveling of dump mass. In critical areas, use of geo textiles/ geo membranes/ clay liners/ Bentonite etc. shall be undertaken for stabilization of the dump.	Presently dump is active and after the certain period suitable native species will be planted over the slope for the stability.
(5)	The Project Proponent shall carry out slope stability study in case the dump height is more than 30 meters. The slope stability report shall be submitted to concerned regional office of MOEFCC.	We are maintaining the dump height within 30 mtrs height, still we have conducted the slope stability study from the IIT-BHU. Slope stability report is attached as <b>Annexure10</b>
(6)	Catch drains, settling tanks and siltation ponds of appropriate size shall be constructed around the mine working, mineral yards and top soil/ over burden/ waste dumps to prevent run off of water and flow of sediments directly into the water bodies (Nallah/ River/ Ponds etc.) The collected water should be utilized for watering the mine area, roads, Green belt development, plantation etc. The drains/ sedimentation sumps etc. shall be de-silted regularly, particularly after monsoon season and maintained properly.	Noted and will be constructed during the mining operations as per Approved Mining Plan.
(7)	Check dams of appropriate size, gradient and length shall be constructed around mine pit and over burden dumps to prevent storm run-off and sediment flow into adjoining water bodies. A safety margin of 50% shall be kept for designing of sump structured over and above peak rainfall (based on 50-year data) and maximum discharge in the mine an it's adjoining area which shall also help in	Noted.



	providing educate retention time period thereby allowing proper settling of sediments/ silt material. The sedimentation pits/ sumps shall be constructed at the corner of the Garland drains.	
(8)	The topsoil, if any, shall temporarily be stored at earmarked site within the mine lease only and should not be kept unutilized for long. The physical parameter of the topsoil dumps like height, width and angle of slope shall be governed as per the approved mining plan and as per the guidelines framed by DGMS w.r.t safety in mining operations shall be strictly adhered to maintain the stability of dumps. The top soil shall be used for land reclamation and plantation purpose.	There is no top soil generated at present and however we will ensure the compliance of conditions as per requirement in future.
VII.	Transportation	
(1)	No transportation of the minerals shall be allowed in case of roads passing through villages/ habitations. In such cases, PP shall construct a 'bypass' road for the purpose of transportation of the minerals leaving an educated gap (say at least 200 meters), so that the adverse impact of sound and dust along with chances of accident could be mitigated. All costs resulting from widening and strengthening of existing public road network shall be borne by the PP in consultation with nodal State Government Department only after required strengthening such that the carrying capacity of road is increased to handle the traffic load. The pollution due to transportation load on the environment will be effectively controlled and water sprinkling will also be done regularly. Vehicular emissions shall be kept under control and regularly monitored. Project should of obtain Pollution Under Control (PUC) certificate for all the vehicles from authorized pollution testing centers.	We are having separate private road for mineral transportation and hence the conditions are not applicable.



(2)	The main haulage road within the mine lease should be provided with a permanent water sprinkling arrangement for dust suppression. Other roads within the mines lease should be wetted regularly with tanker -mounted water sprinkling system. The other areas of dust generation like crushing zone, material transfer points, material yard etc. should invariably be provided with dust suppression arrangements. The air pollution control equipment's like bag filter, vacuum suction hoods, dry fogging system etc. shall be installed at crushers, belt-conveyors and other area prone to air pollution. The belt conveyor should be fully covered to avoid generation of dust while transportation. PP shall take necessary measures to avoid generation of fugitive dust emissions.	We are having the 2-water tanker of each 10KL capacity deployed for the dust suppression on the haul road. The area is far away from the mines area and sufficient dust suppression systems are available.
VIII.	Green Belt	
(1)	The Project Proponent shall develop Greenbelt in 7.5-meter-wide safety zone all along the mine lease boundary as per the guideline of CPCB in order to arrest pollution emanating from mining operations within the lease. The whole Green belt shall be developed within first 5 years starting from windward side of the active mining area. The development of Greenbelt shall be governed as per the EC granted by the Ministry irrespective of the stipulation made in approved mine plan.	We have planted total 5125 nos. of saplings over 2.06 Ha within and around mining lease area as of September 23.
(2)	The project proponent shall carryout plantation/ afforestation in backfilled and reclaimed area of mining lease, around water body, along the roadsides, in community area etc. by planting the native species in consultation with the state Forest Department/ Agriculture Department/ Rural development Department/ Tribal Welfare Department/ Gram panchayat t such that only those species be selected which are of use to the	We have planted total 5125 nos. of saplings over 2.06 Ha within and around mining lease area as of September 23.



cement augur. rej	harmen boart		
	local people. The CPCB guidelines in this respect shall also be adhered. The density of the trees should be around 2500 sapling per hectare. Adequate budgetary provision shall be made for protection and care of trees.		
(3)	The Project Proponent shall make necessary alternative arrangements for livestock feed by developing grazing land with a view to compensate those areas which are coming within the mine list. The development of such grazing land shall be done in consultation with the state government. In this regard, Project Proponents should essentially implement the directions of the Hon'ble Supreme Court with regard to acquisition of grazing land. The sparse tree on such grazing ground, which provide mid- day shelter from the scorching sun, should be is scrupulously guarded/ protected against felling and plantation of such trees should be promoted.		
(4)	The Project Proponent shall undertake all precautionary measure for conservation and protection of endangered flora and fauna and schedule-1 species during mining operations. A Wildlife Conservation plan shall be prepared for the same clearly delineating action to be taken for conservation of flora and fauna. The plan shall be approved by Chief Wildlife Warden of the State Govt.	The entire lease area falls under unclassified forest and we have obtained the forest clearance and hence it is not applicable.	
(5)	And implemented in consultation with the State Forest and Wildlife Department. A copy of Wildlife Conservation Plan and its implementation status (annual) shall be submitted to the Regional Office of the Ministry.	NA	
IX.	Public hearing and human health issues		
(1)	The Project Proponent shall appoint an occupational health specialist for regular as well as	We have appointed occupational health specialist at our dispensary and conduct the medical	



	periodical medical examination of the workers engaged in the mining activities, as per the DGM's guidelines. The records shall be maintained properly. PP shall also carry out occupational health Check-ups in respect of workers which are having ailments like BP, diabetes, habitual smoking, etc. The check-ups shall be undertaken once in six months and necessary remedial/ preventive measure be taken. A status report on the same may be sent to MoEFCC Regional Office and DGMS on half yearly basis.	examination of the workers every year engaged in the mining activities, as per the DGM's guidelines and photos for the same along with sample report is attached herewith as <b>Annexure-11</b>
(2)	The Project Proponent must demonstrate commitment to work toward 'Zero Harm' from their mining activities and carry out health risk assessment (HRA) for identification workplace hazards and assess their potential risks to health and determine appropriate control measure to protect the health and wellbeing of workers and nearby community. The proponent shall maintain accurate and systematic records of the HRA. The HRA for neighborhood has to focus on Public Health Problem like malaria, tuberculosis, HIV, anemia, diarrhea in children under five, respiratory infections due to bio mass cooking. The proponent shall also create awareness and educate the nearby community and workers for sanitation, personal hygiene, hand washing, not to defecate in open, woman health and hygienic (providing sanitary napkins), hazard of tobacco and alcohol use. The proponent shall carry out baseline HRA for all the category of worker and thereafter every five years.	Noted and will be adhered as per requirement.
(3)	The proponents all carry out occupational health surveillance which be a part of HRA and include biological monitoring where practical and feasible, and the test and investigations relevant to the exposure (e.g. for dust X Ray chest for noise audiometric, for lead exposure blood lead, for	Complied and is being done every year.



	welder full ophthalmologic assessment, for manganese miners a complete neurological assessment by a certified neurologist and manganese (Mn) estimation in blood, for inorganic chromium fortnightly skin inspection of hands and forearms by a responsible person. Except routine test all tests would be carried out in a lab accredited by NABH. Records of health surveillance must be kept for 30 years including the result of and the records of physical examinations and tests. The record of exposure due to material like asbestos, hard rock mining, silica, gold, kaolin, aluminum, iron, manganese, chromium, lead, uranium needs to be handed over to the mining Department of the state in case of life of the mines is less than 30 years. It would be obligatory for the state mines Departments to make arrangement for the safe and secure storage of the records including X- Ray. Only conventional X- Ray will be accepted for record purpose and the digital one). X-Ray must made ILO	
(4)	criteria (17 X 14 inches and of good qualities). The Proponent shall maintain a record of performance indicator for workers which include (a) there should not be a significant decline in their body mass index and it should stay between 18.5 - 24.9 (b) the final chest X- Ray compared with the base line X- Ray should not show any capacities, (c) At the end of their leaving job there should be no Diminution in their lungs functions forced expiratory volume in one second (FEV1), forced vital capacity (FVC) and the ratio unless they are a smoker which has to be adjusted, and the effect of age (d) their hearing should not be affected. As a proof an audiogram (first and last need to be represented), (e) they should not have developed any persistent back pain, neck pain and the moment of their hip, knee and other joint should have	Noted and being done every year.



	iractories: power:	
	normal range of movement, (f) they should not have suffered loss of anybody part. The record of the same should be submitted to the Regional Office, MOEFCC annually along with details of the relief and compensation paid to workers having above indications.	
(5)	The Project Proponent ensure that personal working in dusty area should wear protective respiratory devices and this should also be provided with educate training and information on safety and health aspects.	Each workman has been provided with all the necessary PPE's as per the need of work under our EHS policy and ensuring strictly for compliance.
(6)	Project Proponents shall make provision for the housing for workers/ labor or shall construct labor camp within/outside (company owned land) with necessary basic infrastructure/ facilities like fuel for cooking, mobile toilets, mobile STP, safe drinking water, medical health care, creches for kids etc. The housing may be provided in the form of temporary structure which can be removed after Completion of the project related infrastructure. The domestic waste water should be treated with STP in order to avoid contamination of underground water.	We have provided the housing with all amenities for the workmen outside the mining lease area. STP 's are installed to prevent contamination of surface water.
(7)	The activities proposed in action plan prepared for addressing the issues raised during the public hearing shall be completed as per the budgetary provision mentioned in the action plan and within the stipulated time frame. The status report on implementation of action plan shall be submitted to the concern regional office of the ministry along with district administration.	Noted and complied.
Х.	Corporate Environment Responsibility (CER)	
(1)	The activities and budget earmarked for corporate environmental responsibility (CER) as per ministry O.M No 22-65/2017-IA. II (M) dated 01.05.2018 or as proposed by EAC should be kept in a separate	Till date since beginning of the mines, an amount of Rs.198.88 Lakh expenses incurred for the various CER programmes against the planned Rs 251 Lakh.



	bank account. The activities proposed for CER shall be implemented in a time bound manner and annual report of implementation of the same along with documentary proof viz. photographs, purchase documents, latitude and longitude of infrastructure developed and road constructed needs to be submitted to Regional Office MoEFCC annually along with audited statement.	CER activities with expenses attached as Annexure- 1.
(2)	Project Proponent shall keep the funds earmarked for Environmental Protection measures in a separate account and refrain from diverting the same for other purpose. The year wise expenditure of such funds should be reported to the MOEFCC and its concerned Regional Office.	Noted and complied.
XI.	Miscellaneous	
(1)	The Project Proponent shall prepare digital map (land use & land cover) of the entire lease area once in five years purpose of monitoring land use pattern and submit a report to concerned Regional Office of the MoEFCC.	Noted and complied.
(2)	The Project authorities should inform to the Regional Office regarding date of financial closures and final approval of the project by the concerned authorities and the date of start of land development work.	Complied.
(3)	The Project Proponent shall submit 6 monthly compliance reports on the status of the implementation of the stipulated environmental safeguards to the MOEFCC and it concerned Regional Office, Central Pollution Control Board and State Pollution Control Board.	Complied and being done regularly.
(4)	A separate "Environment Management Cell" with suitable qualified manpower should be set-up under the control of a Senior Executive. The Senior Executive shall directly report to Head of the	We have separate Environment management cell with suitable qualified manpower under the senior leadership along with team.



	Organization. Adequate number of qualified environmental scientists and mining engineers shall be appointed and submitted a report to RO, MOEFCC.	
(5)	The concerned Regional Office of the MOEFCC Shall randomly monitor compliance of the stipulated conditions. The project authorities should extend full cooperation to the MoEFCC officer(s) by furnishing the requisite data / information /monitoring reports.	Noted.

	wise expenditure detail of plant EC commitment						
SL No	Activity	Location	Expenditure (Lakh)	Year of execution	Remarks		
		Borolobang, Mirphung,					
	1 Bamboo plantation	Chotolobang, Rongmepi	16.4	2022	Completed		
		SVM and Garampani Govt.					
	Plantation and beautification of school campus	High school	9.66	2022	Completed		
	Community Hall Construction	Kamala Bagan	18.96	2022	Completed		
		Kamala Bagan	18.50	2022	Completed		
	Sports gallery construction	Dithur playground	11.93	2022	Completed		
	Boundary wall construction of school	Umrangso 19 KM L P school	13.23	2022	Completed		
	Mid-day meal cooking house	Umrangso 19 KM L P school	12.23	2022	Completed		
			1				
		Amramlangso & New					
	Construction of spring water storage tank	Borolarpheng	12.62	2022	Completed		
	Water Tanker for community service	Near by village	26.95	2022	Completed		
		Umrangso 19 KM to	20.00	2022	completed		
	Village road development	Hanjanglangso	19.5	2022	Completed		
			15.5	2022	completed		
		Langcherui, Hanjanglangso,					
	Solar Street installation	Dithur	2.5	2022	Completed		
	Skill training for local youths	Nagaon ITI	7.14	2022	Completed		
		Langcherui, Hanjanglangso,					
	Discustly construction C Nee	Borolokhindong, Thrvelangso, Khrongma	7.2	2022	Completed		
	Ring well construction- 6 Nos	KIIIOIIgilia	7.2	2022	Completed		
		Dorbinsip, Kekrangsip,					
		Waridiplai, Nobodi Longukro,					
	Bamboo plantation	Sibraidisa, Chotolangfer	23.1	2023	Completed		
		Dimarazi school, Rongbonhom					
		school, Karbi club, Umrangso					
	Plantation and beautification of school campus	19 KM school and playground	9.66	2023	Completed		
		11					
	Community Hall Construction	Umrangso 19 KM	23.83	2023	PR raised, awaitng for P		
	Boundary wall at Thongnokbe school	Langmeklu	19.96	2023	PR raised, awaitng for P		
	Vision document preparation	Near by village	7.8	2022	Completed		
		Total Expenditure	242.67				

Total Expenditure

242.67

Annexure-3



Garland Drain Provided at New Umrangshu Limestone Mines

# Plantation carried out at safety zone of New Umrangshu Limestone Mines



Annexure-4

# GOVERNMENT OF ASSAM OFFICE OF THE PRINCIPAL CHIEF CONSERVATOR OF FORESTS AND HEAD OF FOREST FORCE, ASSAM ARANYA BHAWAN, PANJABARI, GUWAHATI-37

No. FG.27/ Nodal/ Proposal/ Calcom Cement/ Part-II To

Email: <u>addlpccf.nodal@gmail.com</u> Date: 09.12.2019

The Chief Conservator of Forests Dima Hasao District, Assam, Haflong

Sub:

Diversion of 425.5 Ha of Forest land of USF area in New Umrangso Village, Dima Hasao District (N.C. Hills) for open cast mining of limestone in favour of M/s Calcom Cement India Ltd.

Ref: Government of India's letter No. 8-11/2019Fc dated 25.11.2020.

Sir,

With reference to the above, Please find enclose herewith the "Final Approval" letter granted by Government of India vide letter No. 8-11/2019Fc dated 25.11.2020 against diversion of diversion of 425.5 Ha of Forest land of USF area in New Umrangso Village, Dima Hasao District (N.C. Hills) for open cast mining of limestone in favour of M/s Calcom Cement India Limited. You are, therefore, requested to provide your comments on whether to go for the Final Notification as the Compensatory Afforestation land is already handed over to department by Council taking all the clearances from claims and encumbrances

Please note that issue of final notification for the proposed Compensatory Afforestation area as reserved forest/protected forest prior to handing over the land to the user agency is mandatory.

Encl: As stated above.

Yours faithfully,

(Dr. C Muthy Kumaravel, IFS) Chief Conservator of Forest & Nodal Officer, (F.C. Act), Assam

Copy to:

- 1. The Principal Secretary to the Government of Assam, Environment & Forest Department, Dispur, Guwahati-6 for kind information.
- 2. The Divisional Forest Officer, Dima Hasao Forest Division (West), Haflong for information.
- 3. M/s Calcom Cement India Ltd., 4<sup>th</sup> Floor, Anil Plaza-II, ABC, G.S. Road Guwahati -5 for information.

Chief Conservator of Forests & Nodal Officer (FC Act), Assam

### File No.8-11/2019FC

Government of India Ministry of Environment, Forest and Climate Change (F.C. Division)

Indira ParyavaranBhawan, JorBagh Road, Aliganj, New Delhi: 110003,

Dated: 25th November, 2020

To,

The Addl. Secretary (Forests), Government of Assam, Environment and Forest Department, Dispur, Guwahati-6.

Sub:Diversion of 425.5 Ha. Forest land of USF area in New Umrangshu Village, Dima Hasao Dist. (North Cachar Hills) for opencast mining of limestone in favour of M/s Calcom Cement India Ltd.:reg.

#### Sir,

I am directed to refer to the State Govt. of Assam's letter No.FRS.53/2019/93 dated 15.03.2019 on the subject mentioned above seeking prior approval of the Central Govt. under Section-2 of the Forest (Conservation) Act, 1980 (FCA-1980) and to say that the proposal has been examined by the Forest Advisory Committee (FAC) constituted by the Central Govt. under Section-3 of the aforesaid Act. After careful consideration of the proposal by the FAC and after its recommendation, and approval of competent authority in the Ministry, *In-principle/Stage-I* approval was accorded vide this Ministry's letter of even number dated 23.08.2019 subject to fulfillment of certain conditions. The State Govt. has furnished compliance report in respect of the conditions stipulated in the approval and has requested the Central Govt. to grant the final approval.

2. In this connection, I am directed to say that on the basis of the compliance report furnished by the State Govt. of Assam's letters No. FRS.53/2019/93 dated 27.07.2020 and No. FRS.53/2019/189 dated 28.08.2020, and clarification on FRA by Ministry of Tribal Affairs vide its letter No.23011/20/2020-FRA dated 30.10.2020, *approval* of the Central Govt. is, hereby, accorded under Section-2 of the FCA-1980 for diversion of 425.5 Ha. Forest land of USF area in New Umrangshu Village, Dima Hasao Dist. (North Cachar Hills) for opencast mining of limestone in favour of M/s Calcom Cement India Ltd., subject to following conditions:

A: Conditions which need to be complied prior to handing over of forest land to user agency by the State Govt.:

- i. The Govt.of Assam, Environment and Forest Department shall issue final notification for the proposed CA area as reserved forest/protected forest prior to handing over the land to the user agency. State Govt. shall ensure that the CA area in the final notification shall not be changed without prior approval of Govt. of India and shall not be less than 425.5 ha as proposed in the in the government of Assam notification no FRS 53/2019/123 dated 1st June 2020.
- ii. The State Govt. shall ensure the complete compliance on FRA, 2006 ;

B: Conditions which need to be complied after handing over of forest land to the user agency by the State Govt.:

- i. Legal status of the diverted forest land shall remain unchanged;
- ii. The State Govt. shall ensure that the State Forest Department will raise the Compensatory Afforestation in identified 425.5 ha. non -forest land in village Boro Langherang Village of Dima Hasao West Forest Division, Dima Hasao Distt., Assam in lieu of 425.5 Ha. of forest land, within three years from the issue of approval and maintained thereafter, from the funds deposited by the User Agency. At least 1000 plants per hectare shall be planted as per approved plan/scheme and maintained thereafter subsequently for ten years'. The approved Soil and Moisture Conservation (SMC) activities on the CA land shall be carried out by the State Forest Department;
- iii. The User Agency shall pay the additional amount of NPV, if so determined, as per the final decision of the Hon'ble Supreme Court of India;
- iv. The State Govt. and the user agency shall ensure that 11 ha of moderately dense forest as identified by Regional office in SIR and for which KML/shape file provided, shall maintain as green belt under supervision of State Forest Department;
- v. The State Govt. and the user agency shall ensure that no residential or labour colony shall be constructed over forest land;
- vi. The State Govt. and the user agency shall ensure that period of diversion of the said forest land under this approval shall be for a period co-terminus with the period of the mining lease granted under the Mines and Minerals (Development and Regulation) Act, 1957, as amended and the Rules framed there-under;
- vii. The State Govt. shall ensure that the User Agency shall obtain the Environment Clearance as per the provisions of the Environmental (Protection) Act, 1986, if required;
- viii. The State Govt. shall ensure that no labour camp shall be established on the forest land and the User Agency shall provide fuels preferably alternate fuels to the labourers and the staff working at the site so as to avoid any damage and pressure on the nearby forest areas;
- ix. The State Govt. shall ensure that the forest land proposed to be diverted shall under no circumstances be transferred to any other agency, department or person without prior approval of the Central Government and the layout plan of the proposal shall not be changed without the prior approval of the Central Government;
- x. The State Govt. shall ensure that no damage to the flora and fauna of the adjoining area shall be caused;
- xi. The State Govt. shall ensure that the user agency shall explore the possibility of translocation of maximum number of trees identified to be felled and any tree felling shall be done only when it is unavoidable and that too under strict supervision of the State Forest Department;
- xii. The State Govt. shall ensure that the User Agency shall carry out mining in a phased manner after taking due care for reclamation of the mined over area. The concurrent reclamation plan as per the approved mining plan shall be executed by the User Agency from the very first year, and an annual report on implementation thereof shall be submitted to the Nodal Officer, FCA-1980, in the concerned State Govt. and the concerned Regional Office of the Ministry. If it is found from the annual report that the activities indicated in the concurrent reclamation plan are not being executed by the User Agency, the Nodal Officer or the concern Dy. Director General (Central) may direct that the mining activities shall remain suspended till such time, reclamation activities in the area is satisfactorily executed;
- xiii.It may please note that violation of any of these conditions will amount to violation of FCA-1980 and action would be taken as prescribed in para 1.21 of Chapter 1 of the Handbook of comprehensive guidelines of FCA-1980 as issued by this Ministry's letter No. 5-2/2017-FC dated 28.03.2019;
- xiv. The State Govt. shall ensure that the User Agency shall submit the annual self -compliance report in respect of the above stated conditions to the State Govt., concerned Regional Office and to this Ministry by the end of March every year regularly; and
- xv.The State Govt. shall ensure that the user agency shall comply all the provisions of the all Acts, Rules, Regulations, Guidelines, Hon'ble Court Order (s) and NGT Order (s) pertaining to this project, if any, for the time being in force, as applicable to the project.

Yours faithfully,

Sd/ (Sandeep Sharma) Assistant Inspector General of Forests (FC)

Copy to:

- 1. PCCF (HoFF), Govt. of Assam, Guwahati.
- 2. Nodal Officer, Office of the PCCF (HoFF) Govt. of Assam, Guwahati.
- 3. Dy. Director General (Central), Integrated Regional Office, Shillong.
- 4. User Agency.
- 5. Monitoring Cell of FC division, MoEF&CC, New Delhi.
- 6. Guard file.

Annexure-5 Pollution Control Board:: Assam Bamunimaidam; Guwahati-21 (Department of Environment & Forests :: Government of Assam) Phone: 0361-2652774 & 2550258; Fax: 0361-2550259 Website: www.pcbassam.org No.WB/SLC/T-1113/20-21/10 Dated Guwahati, the 30(9) 2020

ЧЧЭ "CONSENT TO ESTABLISH"

"CONSENT TO ESTABLISH" is hereby granted to M/S. CALCOM CEMENT INDIA LIMITED for setting up a Lime Stone Mining project with production capacity – 7.77 MTPA to be located at New Umrangshu, Tehsil, Umrangshu, Pin-788931, Dist.: Dima-Hasao (Assam) under Section 25 of Water (Prevention & Control of Pollution) Act, 1974 and Section 21 of Air (Prevention & Control of Pollution) Act, 1981 as amended under the following terms & conditions:

- 1. No Air, Water, Soil pollution shall be created by the industry beyond the permissible limits prescribed by the Board. The industry would incorporate adequate pollution control measures before they put the plant into operation.
- 2. To maintain the environment and ecology in the area provisions for planting selected species of tree within the compound and approaches along with provisions for park, garden and fountain shall have to be made. Massive aforestation will have to be made by the industry in the factory and township if any.
- 3. As per provisions of Water (Prevention & Control of Pollution) Act, 1974 and Air (Prevention & Control of Pollution) Act, 1981 any officer, employed by this Board on its behalf shall without any interruption, shall have the right at any time to enter the industry for inspection, to take samples for analysis and any call for any information etc. violation of this right will lead to the withdrawal of this permission.
- 4. As per provisions of the Act, regular monitoring of Air, Water etc. is to be done by the industry from the location/points fixed by the Board and the report to be submitted to the board monthly.
- 5. Effluent carrying drains must be segregated from storm water drain. Any effluent generated must be treated and disposed after compliance of prescribed standard fixed by the Authority.
- 6. Standard linings on flat embankment of effluent pond shall have to be provided in the pond to prevent and control of overflow seepage and leakage of effluent to the nearby areas and ground water.
- 7. To regularise the subsequent "Consent to Operate" the legal provisions of "Consent to Operate" as per Act and Cess Returns as per Cess Act, 1977 shall have to be timely adhered to.
- 8. Gaseous pollution due to the burning of fuel to run engine boiler, kiln etc. should be controlled by adopting preventive measures adequately.
- 9. Solid waste that arises during the operation should be properly graded and disposed of scientifically without causing environmental degradation.
- 10. For Low lying areas, special care is to be taken by the industry to prevent any overflow, seepage and leakage of effluent.

Contd....p/2

- 11. Fire warning (Alarm, Siren) is to be installed by the unit to guard against accidental pollution/ mishap together with fire fighting devices.
- 12. All pipe connection, Joints; fittings etc. in the factory and plant are to be frequently checked and shall be leak proof all the time.
- 13. Proper housekeeping and adequate maintenance has to be ensured/ enforced as per provisions of Acts.
- 14. All unwanted Toxic Chemical/Fluid/Gases are to be taken care of as per prescribed norms.
- 15. Production process is to be monitored and in the event of danger immediate shut down is to be ensured by the industry.
- "CONSENT TO ESTABLISH" has been issued basing on the particulars furnished by the applicant and subject to imposition to further/more conditions if warranted by the subsequent development.
- 17. "CONSENT TO ESTABLISH" will be valid till the date of commissioning of the unit or 5 (five) years whichever is earlier.
- 18. Healthy working environment for the worker must be maintained and there should not be health Hazard to the workers for in adequate arrangement for ventilation, dust removal arrangements should be adequate and full proof for the health of the workers. Their health should be regularly monitored.
- 19. The unit must submit compliance report of action taken on the conditions given by the Board before commissioning of the plant.
- 20. Adequate trees should be planted and maintained in the vacant space of the premises and all around the factory and township if any.
- 21. The Board will be at liberty to withdraw the "CONSENT TO ESTABLISH" at any time without notice, if necessary steps for prevention of pollution and prevention of degradation of environment is not taken by the industry as per mentioned conditions.
- 22. This issuance of the "CONSENT TO ESTABLISH" does not convey any property right in their real or personal property or any exclusive privileges nor does it authorize any injury to private property nor any invasion right any infringement of Central, State or Local Laws or Regulations.
- 23. The **"CONSENT TO ESTABLISH"** does not authorize or approve the construction of any physical structures or facilities or the undertaking of any work in any natural watercourse except of the works specially instructed herein.
- 24. The industry shall not discharge any wastewater outside the campus.
- 25. No fugitive emission shall be created by the unit.
- 26. The applicant shall maintain the general ambient air quality standards.
- 27. The industry shall not use any fuel, which may create pollution problem.
- 28. No noise pollution is to be created by the industry.
- 29. Noise dampening wall have to be arranged.

Contd....p/3

- The industry must comply to the National Ambient Air Quality Standards as per-Schedule – VII under Rule, 3(3B) of the Environment (Protection) Rules, 1986
- 31. Necessary steps are to be taken to maintain Ambient Air Quality standards in respect of Noise as per the Noise Pollution (Regulation and Control) Rules, 2000 as amended till date.
- 32. Adequate fire fighting measures with fitting like fire hydrant etc. shall have to be provided in order to prevent accident.
- 33. The Board will have the liberty to withdraw the "CONSENT TO ESTABLISH" if adequate pollution control and safety measures are not taken.

Memo No.WB/SLC/T-1113/20-21/10–A, Copy to:

a contraction

Member Secretary (i/c) Dated Guwahati, the 3e(g) 2020

- M/s. Calcom Cement India Limited; C/o Padmanav Chakravarty (Regional Manufacturing Head), New Umrangshu, Tehsil, Umrangshu, Pin-788931, Dist.: Dima-Hasao (Assam) for information & necessary action. The "CONSENT TO ESTABLISH" is valid subject to fulfillment of above terms & conditions and also subject to obtaining necessary permission from other Competent Authorities. This has the reference to your online application vide No. 14684
- 2. The Under Secretary to the Govt. of Assam, Department of Environment & Forests, Dispur, Guwahati 6 for favour of information.
- 3. The Deputy Commissioner, Dima-Hasao district for favour of information.
- 4. The General Manager, DI&CC, Dima-Hasao for favour of information.
- The Regional Executive Engineer (i/c); Regional Lab cum Office, Silchar; Pollution Control Board, Assam for information & necessary action. The "CONSENT TO ESTABLISH" is valid subject to fulfillment of above terms and conditions and also subject to obtaining necessary permission from other Competent Authorities.

Difitation

Member Secretary (i/c)

-3-

Annexure-5



# Pollution Control Board:: Assam Bamunimaidam: Guwahati-21

(Department of Environment & Forests :: Government of Assam) Phone: 0361-2652774 & 2550258; Fax: 0361-2550259 Website: www.pcbassam.org

No. WB/SLC/T-1113/20-21/21

Dated Guwahati, the 6<sup>th</sup> Apr, 2023

# "CONSENT TO OPERATE"

"CONSENT TO OPERATE" (CTO) under Section 25 of the Water (Prevention & Control of Pollution) Act, 1974 and Section 21 of the Air (Prevention & Control of Pollution) Act, 1981 as amended and Rules Framed there under is granted to:

i)	Name of Industry	:	M/s Calcom Cement India Ltd.
ii)	Name of the Occupier / Applicant and Designation	:	Sri Padmanav Chakravorty, Regional Manufacturing Head
iii)	Address of the unit	:	New Umrangsho, Umrangsho, Dist. Dima Hasao, Assam - 781005
iv)	Cost of the project	:	Rs. 12000.00 Lakhs.
v)	Details of the project & category	:	Lime Stone Mining (417.50 Ha) (Red category)

S1. No.	Product	Capacity	
1.	Lime Stone Mining	7.77 MTPA	

## **TERMS AND CONDITIONS:**

- 1. The Consent to Operate (CTO) has been accorded based on the particulars furnished by the applicant vide Application ID: 1626961 and subject to addition of further or more conditions if so warranted by subsequent developments. The CTO will automatically become invalid if there is any changes, modification, alteration, expansion or deviation is made in actual practice.
- 2. The CTO is valid till **31.03.2024**.
- 3. The CTO may be modified, suspended in whole or in part or withdrawn by the Board during its term for cause including, but not limited to the following:
  - a) Violation of any Terms and Conditions of this CTO;
  - b) Obtaining the CTO by misrepresentation or failure to disclose fully all relevant facts;
  - c) If any genuine complaint received.
- The unit shall comply with all the stipulated and general conditions of Environment Clearance granted to the unit by MoEF vide EC No.J-11015/202/2011-IA.II(M); dtd: 11<sup>th</sup> June 2020.
- 5. The project proponent shall develop a greenbelt / Plantation area with native trees covering at-least 33% of total plot area for the development of greenbelt and carbon sink.
- 6. The project authority should install a Display Board as per the Boards notification No.PCBA/LGL-95/2021/Notification/01 dtd.11.11.2021 (Appendix-A).

Contd...p/2

43

- 7. As per the provisions of the Water (Prevention and Control of Pollution) Act, 1974 as amended and the Air (Prevention and Control of Pollution) Act, 1981, as amended, any Officer empowered by the Board on its behalf shall have without interruption, the right at any reasonable time to enter the unit for inspection, collection of sample for analysis and may call for any information as deemed necessary. Denial of this right will cause withdrawal of the Consent to Operate.
  - 8. The unit shall apply for renewal of CTO atleast 90 days before expiry. The Board has decided to renew CTO for five (5) years, if the project proponent submits application with due payment of CTO fees.

# **Specific Conditions:**

## A) Air Aspects:

- 1. The following pollution control measures shall be implemented by the project authority
  - a) Dust containment cum suppression system at the material handling points to minimize fugitive emission.
  - b) Haul road shall be made metallic.
  - c) Regular cleaning and wetting of ground within the premises.
  - d) Water sprinklers along the haul roads connecting the mine and cement plant.
- The Ambient Air Quality within the mine premises and surrounding areas shall be maintained within the National Ambient Air Quality Standards as notified by MoEF&CC, Govt. of India, vide G.S.R.826(E) dtd.18.11.2009, especially w.r.t. PM<sub>2.5</sub> and PM<sub>10</sub> as mentioned herein under:

	Pollutant	Time Weighted Average	Concentration in Ambient Air		
Sr. No.			Industrial, Residential, Rural & Other Area	Ecologically Sensitive Area (notified by Central Government)	
1.	Particulate Matter (size less than $10\mu g$ ) or PM <sub>10</sub> ( $\mu g/m^3$ )		60 100	60 100	
2.	Particulate Matter (size less than 2.5 $\mu$ g) or PM <sub>2.5</sub> ( $\mu$ g/m <sup>3</sup> )		40 60	40 60	

3. The unit shall comply with the Noise Level Standards, notified by MoEF&CC, Govt. of India, vide as per GSR. 7, dated: Dec.22, 1998, as mentioned herein under:

Limit in a	dB (A) Leq
Day Time (6:00AM-10:00PM)	Night Time (10:00PM-6:00AM)
75	. 70

## **B)** Solid Waste Aspects:

- 1. Top soil shall be stacked properly for further reclamation of mine.
- 2. Over burden dumps (OBD) shall be properly managed.
- 3. Adequate system should be adopted on reduction of waste generation and enhancement of re-utilization & recycling of waste material.

4. Adequate facility should be created for collection, storage, transportation, treatment and disposal of non-hazardous solid waste generated from the unit.

-3-

- 5. Adequate system should be adopted on reduction of waste generation and enhancement of re-utilization and recycling of waste materials.
- 6. Solid waste generated in the unit shall be disposed of as per the provisions of the Solid Waste Management Rules, 2016.
- 7. The unit shall compost organic waste generated in the canteen/kitchen within the premises

### C) Hazardous Waste Aspects:

- 1. The unit shall obtain Authorization under the Hazardous and Other Waste (Management & Trans-boundary Movement) Rules, 2016 from the Board.
- 2. Adequate facility shall be provided for collection and storage of used spent oil, which shall be sent to registered recyclers for recycling.
- The unit shall maintain a record regarding generation of hazardous wastes in Form-III of the Rules.
- 4. Appropriate facility shall be created for handling, storage, treatment & disposal of any Hazardous waste generated by the industry in accordance to the provisions of the H&OW Rule including Notification, Guidelines issued there under.
- 5. The unit shall identify and quantify all streams of Hazardous Waste generation as per Schedule-I and maintain proper record in Form-III of the said Rules.
- 6. The unit shall submit the annual return under the said Rule, in Form-IV, within 30<sup>th</sup> June every year.

The unit shall submit compliance report of the mandated conditions by April 15 of every year to Member Secretary, PCBA as well as to Regional Office, Silchar. The Board will have the liberty to withdraw the CTO if adequate pollution control and safety measures are not taken.

(Shantanu Kr. Dutta) Member Secretary

(Shantanu Kr. Dutta) Member Secretary


Memo No. WB/SLC/T-1113/20-21/21-A

Dated Guwahati, the 6<sup>th</sup> Apr, 2023

Copy to:

M/s. Calcom Cement India Ltd., New Umrangsho, Umrangsho, Dist. Dima Hasao, Assam - 781005 – for information & compliance of conditions.

1.0.16



No. PCBA/LGL-95/2021/Notification/01

Dated Guwahati, the 11th Nov, 2021

In exercise of the powers conferred under Section-5 of the Environment (Protection) Act, 1986 as amended till date and keeping in view the need of public interest towards dissemination of vital information regarding Consent/Authorization of this Board, all industries are hereby directed to install a Display Board of minimum size 5'x4', near the main entrance gate.

The format of the display board is given below:

Description of Consent/Authorization	Details
Consent to Establish (CTE)	No.: Date of Issue:
Consent to Operate (CTO)	No.: Date of validity:
Authorization under Hazardous & Other waste (Management & Transboundary Movement) Rules, 2016 (if applicable)	No.: Date of Issue: Date of validity:

Member Secretary

Memo No. PCBA/LGL-95/2021/Notification/01-A

Dated Guwahati, the 11th Nov, 2021

- I. The Commissioner & Secretary to the Govt. of Assam, Department of Environment & Forest, Dispur for kind information.
- 2. P.A. to the Chairman, PCBA for kind appraisal of the Hon'ble Chairman.
- 3. The All Regional Heads, PCBA for information & necessary action.
- M/S APS Advertising Pvt. Ltd, Guwahati-1. They are requested to publish the "NOTICE" in "the Assam Tribune" and "Dainandin Barta" on 12.11.2021.
- 5. Notice Board, Head Office / Website (www.pcbassam.org), PCBA.

lember Secretary





#### জন, বধবাৰ, ২০২০

### কেৰালাৰ পৰা অহা 'শ্ৰমিকৰেল'ত মেৰাপানীৰ মহিলাই জন্ম দিলে সন্তান আমাৰ খবৰ, বৰপেটাৰোড, ১৬ জন ৷ বৰপেটাৰোডৰ চিকিৎসালয়ত

উপস্থিত হোৱাৰ লগে লগে মহিলাগৰাকী পৰা এগৰাকী মহিলাই ৰেলযোগে আহি প্রসর বেদনাত ছটফটাই আছিল। ঠিক তেনে থকা সময়ত সোমবাৰে ৰেলৰ দ্বাৰ দময়তে মহিলাগৰাকীয়ে ৰেলৰ দ্বাৰ ভিতৰতে সন্তান জন্ম দিবলগীয়া ঘটনা ভিতৰতেই এটি কন্যা সন্তান জন্ম দিয়ে। সংঘটিত হৈছে। মহিলাগৰাকীৰ নাম নিমা মহিলাগৰাকীৰ লগত অইন কোনো লোক চেতিয়া। মহিলাগৰাকীৰ ঘৰ গোলাঘাট নথকাৰ ফলত বৰপেটাৰোডৰ ৰেলৱে জিলাৰ মেৰাপানীত। কেৰালাৰ পৰা ষ্টেচন কৰ্ত্তপক্ষই ১০৮ এম্বলেঞ্চক খবৰ দি মহিলাগৰাকীক বৰপেটাৰোডৰ স্পেচিযোল শ্ৰমিক ৰেলযোগে মহিলাগৰাকী গোলাঘাটৰ মেৰাপানীৰ নিজ গৃহলৈ আহি থকা সময়ত সোমবাৰে চিকিৎসালয়ত ভৰ্ত্তি কৰায়। জন্ম দিয়া কন্যা সন্তানটিৰ লগতে মহিলাগৰাকী



#### লকডাউনৰ পূৰ্বে নিমা চেতিয়া নামৰ মতি লাগৰাকীৰ গিৰীযেক ভাইটি চেতিয়াই বিশেষ কামত মেৰাপানীস্থিত নিজ ঘৰলৈ আহিছিল যদিও লকডাউনৰ বাবে কেৰালালৈ উভতি যাব পৰা নাছিল। পথৰ দুৰৱস্থা পথত ভুঁই ৰুই

অৱস্থাত আছে বুলি চিকিৎসবে

জানিবলৈ দিয়ে। গোলাঘাটৰ মেৰাপানীৰ

মহিলাগৰাকীৰ গিৰীয়েক ভাইটি

চেতিয়াৰ লগত কেৰালাৰ টাইলছ

কৰ্মৰত

আছিল

Annexure-6

সুস্থ

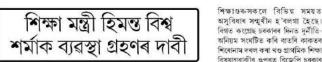
কোম্পানীত

প্ৰতিবাদ ৰাইজৰ বিতৰ্কিত বিধায়ক শিলাদিত্যৰ অকৰ্মণ্যতাক খিক্সাৰ আমাৰ খবৰ, হোজাই, ১৬

পৃষ্ঠা 🕑

জুন ঃ সকলো সময়তো বিতৰ্কিত মন্তব্য কৰা বিশেষকৈ বাংলাদেশী মুছলমানক টাৰ্গেট কৰি লোৱা হোজাইৰ বিধায়ক শিলাদিত্যৰ সমষ্টিত এই বাৰ জনতাৰ উদ্ভাল প্ৰতিবাগ পথৰ দুৰবস্থাৰ বাবে হোজাইৰ ২নং আমতলা গাঁৱৰ ৰাইজে পথত ভুঁই ৰুই সাব্যস্ত কৰিলে প্ৰতিবাদ এজাক বৰষুণে ব্যাহত কৰিছে যাতায়াত ব্যৱস্থা পথৰ মেৰামতিৰ দাবীত শতাধিক গাঁওবাসীয়ে পথৰ মাজত ভুঁই ৰুই প্ৰতিবাদ সাব্যস্ত কৰাৰ লগতে বিধায়ক শিলাদিত্য হায় হায় ধ্বনি দিয়ে। হোজাই চহৰৰ পৰা মাত্র তিনি কিলোমিটাৰ নিলগৰ পথছোৱাৰ দুৰৱস্থাৰ বজ ল'বলৈ আচৰি নাট বিতৰ্কিত বিধায়কগৰাকীৰ শীঘ্ৰে পথছোৱা মেৰামতি

নকৰিলে পৰৱৰ্তী নিৰ্বাচনত বিজেপিক ভোট নিদিয়াৰ সিদ্ধান্ত স্থানীয় ৰাইজৰ। সৰহ সংখ্যক বিজেপি দলৰ সমৰ্থক থকা গাঁওবাসীয়ে তীৱ ক্ষোভত বিজেপি চৰকাৰ হায় হায়, শিলাদিতা হায় হায় আদি শ্ল'গানেৰে প্ৰতিবাদ সাব্যস্ত কৰে



এই সমূহ ছাত্র-ছাত্রীক নিদি থ পৰিমাণতকৈ কমকৈ বিতৰণ কৰি সেইসমূহৰ অংশ কাৰ্যালয়টোৰ বিষয়া কৰ্মচাৰীক দিব লগা হৈছে। উল্লেখ্য যে খণ্ড প্ৰাথমিক শিক্ষাবিষয়াগৰাকীৰ লগতে জনৈক দাসগুপ্তা উপাধিৰ কৰ্মচাৰীজন দীৰ্ঘদিন ধৰি কাৰ্যালয়টোত থকাৰ বাবে বিভিন্ন দুনীতি-অনিয়ম সংঘটিত কৰিবলৈ সাহস গোটাব পাৰিছে। যাৰ পৰিপ্ৰেক্ষিতত বিদ্যালয়ৰ

মধিক বিদ্যালয়ৰ অৰ্থ-শতাধিক শিক্ষক শিক্ষয়িত্ৰীয়ে অভিযোগ কৰা অনসৰি খণ্ড প্ৰথামিক শিক্ষাবিষয়াগৰাকীৰ লগতে কৰ্মচাৰী জনৈক দাসগুপ্তা আৰু আন কেইবাগৰাকীও কৰ্মচাৰীয়ে টাইম স্নেলৰ উপৰিও দৰমহাৰ বিল, বাৰ্ষিক আয়কৰ ৰেহাইৰ নামত ধন সংগ্ৰহ কৰাৰ লগতে মধ্যাহন ভোজনৰ নামত অহা টকাৰ সিংহভাগ লৈ আহিছে। লকডাউন চলি থকাৰ সময়ত বিদ্যালয়লৈ অহা চাউল. াই লৰ ধন আদি মধ্যাহন ভোজনৰ

নিছে খৰি কাটিবলৈ তাক কৌশলেৰে এৰাই

চলিছে আৰু আনসকল দেওবাৰ হোৱাৰ বাবেই কাঠ কাটিবলৈ যোৱা নাছিল বুলি

উল্লেখ কৰিছে। গ্ৰন্থ ততে বিনোদৰ হত্যাকাণ্ড এক পূৰ্ব পৰিকল্পিত হত্যাকাণ্ড হোৱাৰ যথেষ্ট গল আছে।

তীব্ৰ নিন্দা, ২০ লাখ টকাৰ ক্ষতিপূৰণৰ

দাবী আটছাৰ

অৰুণাচলী দুৰ্বৃত্তই গুলীয়াই হত্যা কৰা বিনোগ

ৰাজগড়ৰ হত্যাকাণ্ডৰ তীব্ৰ গৰিহণা দিছে বিশনাথ জিলা আঁটচাৰ সভাপতি ধীৰাজ

তাঁতী আৰু সম্পাদক নীলোৎপল ৰবি দাসে। আটছাই বিনোদ ৰাজগড়ৰ হত্যাকাৰীক

কৰায়ত্ত কৰি উপযুক্ত শান্তি বিহিবলৈ দাবী

জনায়। বিনোদৰ পৰিয়ালক ২০ লাখ টকাৰ

ক্ষতিপূৰণ দিয়াৰ বাবে দাবী জনাই

সংগঠনটোৱে। বিশ্বনাথ শাখা অটছা

বিন্ধনাথ আছু, যুৱ ছাত্র পৰিষদ, সংগ্রামী যুৱ ছাত্র পৰিষদ, বিন্ধনাথ আচা, আগছু,

কাৰ্বি ছাত্ৰ সন্থা আদি বিভিন্ন সংগঠনে এই হত্যাকাণ্ডৰ তীব্ৰ গৰিহণা দিছে আৰু দোষীক

উপযুক্ত শান্তি প্ৰদানৰ দাবী তুলিছে।

জনৈক দাসগুপ্তা উপাধিৰ এগৰাকী কৰ্মচাৰীয়ে 19.19 থাগমিক শিক্ষাবিষয়াগৰাকীৰ সেউজ সংকেততে বিভিন্ন সময়ত কাৰ্যালয়টোৰ অধীনৰ বিদ্যালয়সমূহৰ শিক্ষক-শিক্ষয়িত্ৰীৰ পৰা ধন সংগ্ৰহ কৰাৰ অভিযোগ উত্থাপিত হৈ আহিছে। শেহতীয়াকৈ ৰাজ্য চৰকাৰৰ বিত্ত বিভাগে শিক্ষক-কৰ্মচাৰীক নিয়ম অনুসাৰে দৰমহাৰ ওপৰত নিৰ্দিষ্ঠ শতাংশ অনসৰি টাইম স্কেল প্ৰদান কৰি আহিছে। এই টাইম স্কেল প্ৰদানৰ নামত সকলো শিক্ষক-শিক্ষয়িত্ৰীৰ পৰা ২০০০-৩০০০ টকাকৈ সংগ্ৰহ কৰিছে। শিক্ষক-শিক্ষয়িত্রীসকলে দিবলৈ অমান্তি হ'লে উইম স্কেল নাপাব বলি ভাবকি প্রদান কৰিছে। কাৰ্যালয়টোৰ অধীনৰ দহখনৰে

বিজেপি নেততাধীন ৰাজ্য চৰকাৰে দনীতিৰ ক্ষেত্ৰত শন্য সহনশীলতা নীতি গ্ৰহণ কৰাৰ বিপৰীতে একাংশ কাৰ্যালয়ৰ বিষয়া-কৰ্মচাৰীয়ে কৰা দুৰ্নীতি-অনিয়মে চৰকাৰৰ এই বিষয়টো ফটকাৰ ফেনত পৰিণত কৰিছে। প্ৰতিটো কাৰ্যালয়ত হোৱা দৰ্নীতি সন্দৰ্ভত বিভিন্ন সংবাদ মাধ্যমত বাতৰি পৰিৱেশন হৈ আহিলেও গা-লবা নাই চৰকাৰৰ। দুৰ্নীতি নিবাৰক শাখাই বিভিন্ন সময়ত এনেধৰণৰ বিষয়া কৰ্মচাৰীৰ বিৰুদ্ধে ব্যৱস্থা গ্ৰহণ কৰি আহিলেও কোনো কাৰণতে দ্বীতি নিৰাময় হোৱা পৰিলক্ষিত হোৱা নাই। আমাৰ হাতত পৰা তথা অনুসৰি নগাঁও জিলাৰ ৰূপহী গ্ৰাথমিক শিক্ষা খণ্ডৰ াৰ্যালয়ত চলি আহিছে বিয়াগোম

বিশ্বনাথৰ অৰুণাচল সীমান্তৰ

পাচলগীত খৰিকটীয়াক গুলীয়াই হত্যা

অৰুণাচলী দুৰ্বৃত্ত-

এনডিএফবি জডিত

থকাৰ সন্দেহ

ৰাজগড়ক গুলীয়াই হত্যা কৰি সেই স্থানতে পেলাই থৈ যায়। লগে লগে সেই স্থানৰ

গৰা মৃত বিনোদৰ বন্ধু সোমইনা দৈমাৰীয়ে

গলায়ন কৰি মত বিনোদৰ পৰিয়ালক জনাই

এই ঘটনা। তাৰ পাছতে মৃত বিনোদৰ

পৰিয়ালৰ লোকে গাঁৱৰ কেইজনমান

লোকক লৈ সেই স্থানৰ পৰা লৈ আহে মৃত

বিনোদৰ নিথৰ দেহ। ইতিমধ্যে মত বিনোদৰ

াৰত উপস্থিত হৈছে দণ্ডাৰ্যীশৰ লগতে

বিশ্বনাথ জিলাৰ উচ্চপদস্থ আৰক্ষী বিষয়া

আৰু আৰম্ভ কৰিছে ঘটনা সন্দৰ্ভত তদস্ত

সম্প্ৰতি আৰক্ষীয়ে সোধা-পোছাৰ বাবে

বিনোদৰ বন্ধু সোমইনা দৈমাৰীকো

আৰক্ষীয়ে নিজৰ জিম্মাত লৈছে। উল্লেখ

যে সীমাক কেন্দ্ৰ কৰি অসম আৰু

কেগাচলৰ আজন দীৰ্ঘটন পৰি বিবাদ চলি

আছে। বিগত সময়ত অৰুণাচলী দুৰ্বৃত্তই

কেইবাবাৰো সীমান্তত গুলীচালনাৰ দৰে

ঘটনা সংঘটিত কৰিছে। আনহাতে প্ৰশাসনে

এয়া দৰ্বন্তৰ দ্বাৰা সংঘটিত হৈছে বলি মন্তব্য

এনডিএফবি স্বডিত আছে বলি মন্তব্য

কৰিছে। সীমান্তবাসীৰ এনে দুখ-দুৰ্দশা

মাজতে বালিচাং আৰক্ষীয়ে গ্ৰেপ্তাৰ কৰিছে

বিশ্বজিৎ দৈমাৰী নামৰ যুৱকজনে গুলী মৰা

লোকজনৰ লগতে থকা বুলি আৰক্ষীক স্বীকাৰোন্ডি দিছে। প্ৰত্যক্ষদৰ্শী বিশ্বজিতে

ম্প্ৰতি উগ্ৰপন্থীৰ ভয়ত প্ৰকাশৰ পৰা বিৰহ

আছে। ইতিমধ্যে বিশ্বনাথ জিলা আৰক্ষী

অধীক্ষকে এক গোপন স্থানত হত্যাকাণ্ড

সন্দৰ্ভত জেৰা অব্যাহত ৰাখিছে বিশ্বজিতক।

প্রত্যক্ষদর্শী বিশ্বজিতে এই প্রতিবেদকব

জানিবলৈ দিয়া মতে যোৱা দেওবাৰে কাঠ

বিশ্বজিতে জোৰকৈ অসম-অৰুণাচল

সীমান্ডলৈ লৈ গৈছিল। বিশ্বজিতে কোনে

গটিবলৈ বিনোদ আৰু সোমইনাক

শক্তিৎ দৈমাৰী নামৰ এজন যুৱকক

গৰীতে স্থানীয় লোকে এই ঘটনাত

টহিম স্কেলৰ নামত ব্যাপক ধন সংগ্ৰহ চাৰি বছৰীয়া শিশু আমাৰ খবৰ, আশাৰীকান্দি, ১৬ জুন : ধুবুৰী জিলাৰ গৌৰীপুৰ চহৰৰ তনং বাঁৰ্ডৰ বাসিন্দা তথা চাৰি বছৰীয়া শিশু জুই সাহাৰ শৰীৰত কৰ'না সংক্ৰমণৰ ঘটনা পোহৰলৈ অহাত গৌৰীপৰত সংক্ৰমণৰ ঘটনা তিনিলৈ বৃদ্ধি পায়। প্রশান্ত সাহা আৰু মাতৃ ববিতা সাহাৰ কন্যা জুই সাহাই যোৱা ১ জনত পশ্চিমবংগৰ বৰুলা অঞ্চলত থকা মোময়েকৰ ঘৰৰ পৰা গৌৰীপুৰৰ নিভ ঘৰলৈ আহি ঘৰতে কোৱাৰেণ্টীন হৈছিল উক্ত দিনা স্বাস্থ্য বিভাগে স্বাস্থ্য পৰীক্ষাৰ প্ৰত্ৰিন্যা সম্পন্ন কৰি কোৱাৰেণ্টীন হোৱাৰ অনমতি দিয়ে। এনে সময়তে আজি উক্ত স্বাস্থ্য পৰীক্ষাত জুই সাহাৰ শৰীৰত কৰ'না সংক্রমণ হোৱা বুলি জনা গৈছে। প্রশাসনে জুই সাহা আৰু মাতৃ ববিতা সাহক বৰপেটালৈ প্ৰেৰণ কৰা বুলি জনা গৈছে।

আয়াৰ বিশেষ খবৰ, বিশ্বনাথ চাৰিয়ালি

১৬ জুন ঃ বিশ্বনাথ জিলাৰ বালিচাঙৰ

পাচলগীৰ অসম-ডাৰনাচল সীমান্ত ৰজাজ

হৈ পৰিল দুৰ্বৃত্তৰ গুলীচালনাত। সীমান্ত

অঞ্চলত বসবাস কৰা এজন আদিবাসী

লোকক হত্যা কৰাক লৈ তীব্ৰ উদ্বেজনাৰ

সৃষ্টি হৈছে সীমান্ত অঞ্চলটোত। ঘটনা

সন্দর্ভত একাংশ সীমান্তরতী লোকে

জনোৱা মতে পনৰ অসমীয়াৰ ওপৰত

সন্দেহজনক অৰুণাচলীয়ে গুলীবৰ্ষণ

কৰিছে। আনহাতে আন একাংশৰ মতে

এনডিএফবিৰ দ্বাৰা সংঘটিত হৈছে এই

নৃশংস হত্যাকাণ্ড। উল্লেখ্য যে অসম

অৰুণাচল সীমান্তত খৰি কাটিবলৈ যোৱ

এজন আদিবাসী লোকক দৰ্বন্তই গুলীয়াই

হত্যা কৰাক কেন্দ্ৰ কৰি এক উত্তপ্ত

পৰিস্থিতিৰ সষ্টি হয়। নিহত ব্যক্তিজনৰ নাম

হৈছে বিনোদ ৰাজগড়। উল্লেখ্য যে সোমবাৰে বিনোদ ৰাজগড আৰু তেওঁৰ বন্ধ

সোমইনা দৈমাৰীয়ে বিশ্বনাথৰ অসম-অৰুণাচল সীমান্তলৈ গৈছিল খৰি

কাটিবলৈ। কিন্তু কোনো দুর্বৃত্তই বিনোদ

TOPA & A

শোণিতপুৰত

পাঁচজনৰ শৰীৰত

কৰ'না পজিটিভ

আক্ৰান্তৰ সংখ্যা ৭৩ জনলৈ বৃদ্ধি

আমাৰ খবৰ, তেজপৰ, ১৬ জন ঃ

শোণিতপুৰত আৰু পাঁটগৰাকী লোক-

শৰীৰত কৰ'না পজিটিভ ধৰা পৰিছে।

আনুষ্ঠানিক আৰু হোম কোৱাৰেণ্টীনত থকা

লেকিকেইজন ক্ৰমে— জিলাখনৰ ২নং

মিছামাৰী ধনমাৰীৰ সমন দাস (১৮)

গতাচীপুৰৰ ৰবী বসুমতাৰী (২১), অকাৰন্তি

মিৰিৰ সুৰজ ভক্ত (২৫), চিতলমাৰীৰ পৰিমল মণ্ডল (২১) আৰু ৰঙাপৰাৰ তনয়া

আগৰবালা (১৯) বুলি চিনাক্ত কৰা হৈছে ইয়াকে লৈ শোগিতপৰত কৰ'না পজিটিভৰ

গৌৰীপুৰত পুনৰ

কৰ'নাত আক্ৰান্ত

সংখ্যা ৭৩লৈ বৃদ্ধি পালে।



ৰাঘজান কাণ্ডৰ ভক্তভোগীক আজমল ফাউণ্ডেচনৰ সাহায়া, মঙলবা

# হত্যাকাৰীক ফাঁচীৰ দাবী উঃ পুঃ সংখ্যালঘু ছাত্ৰ সংস্থাৰ তেজপুৰত প্ৰেমিকাক ডিঙি ৰেপি হত্যা ঃ উটুৱাই দিলে মৃতদেহ

গঠন হোৱা চাৰি বছৰ অতিক্ৰম হোৱা

পাছতো কিয় ব্যৱস্থা গ্ৰহণ কৰা নহ'ল

সেইটো ডাঙৰ প্ৰশ্ন হিচাপে চৰ্চিত হৈছে।

বিশেষকৈ মেনেজ মাষ্টাৰ হিচাপে পৰিচিত খণ্ড প্ৰাথমিক শিক্ষা বিষয়াগৰাকীয়ে

ধ্বাঁতন কৰ্তপক্ষক মেনেজ কৰি একেঞ্চ

চকী থামোচ মাৰি ধৰি ৰাখিছে। এইক্ষেত্ৰত

অসম চৰকাৰৰ শিক্ষা, স্বাস্থ্য, বিন্ত আদি

বিভাগৰ মন্ত্ৰী ড° হিমন্ত বিশ্ব শৰ্মাই কি

বাবস্থা গ্ৰহণ কৰে সেয়া লক্ষণীয় বিষয়

হিচাপে বিবেচিত হ'ব।

যদিখান চলাই যদিও মঞ্চমাৰ কোনে সন্ধান নাপালে। সন্ধিয়া হোৱা বাবে এছডিআৰএফে অভিযান সামৰে যদিও আজি পনৰ মঞ্জমাৰ সন্ধানত অভিযান চলায়। ইফালে এই ঘটনাক কেন্দ্র কৰি অঞ্চলটোত নিশা দুপৰলৈ সৃষ্টি হয় উত্তেজনা। স্থানীয় লোক তথা উত্তৰ-বাঞ্চল সংখ্যালঘু ছাত্র ইউনিয়নৰ প্ৰতিনিধিয়ে হত্যাকাৰী ছাদ্দামৰ ফাঁচীৰ দাবী তুলি পৰিৱেশ উত্তাল কৰি তোলে ঘটনাস্থলীত তেজপুৰ আৰক্ষীৰ এটা বৃহৎ দল লৈ উপস্থিত হয় শোণিতপুৰৰ উপ আৰক্ষী অধীক্ষক ড'ৰম্মিৰেখা শৰ্মা সম্প্ৰতি বৰঘাট আৰক্ষী চকীত থকা হত্যাকাৰী ছান্দামে ডিঙি চেপি মঞ্জুমাক হত্যা কৰাৰ কথা স্বীকাৰ কৰাৰ বিপৰীতে বিষয়টো অস্বীকাৰ ক

#### ৰাজহুৱা জাননী

এই জাননীৰ দ্বাৰা জনোৱা হ'ল যে মেছাৰ্ছ কেলক'ম চিমেণ্ট ইণ্ডিয়া লিমিটেড (ডালমিয়া চিমেণ্ট (ভাৰত) লিমিটেডৰ এক সহায়ক) পঞ্জীকৃত ঠিকনা ঃ অনিল প্লাজা II, চতুর্থ মহলা, এবিচি, জি.এছ, ৰোড, গুবাহাটী কামৰূপ, অসম-৭৮১০০৫য়ে পৰিৱেশ, কা আৰু জলবায় পৰিৱৰ্তন ষন্ত্ৰালয় (এমঅ'ইএফচিচি), ভাৰত চৰকাৰৰ এফ.নং জে ১১০১৫/২০২/২০১১-Iএ II(এম) দিনাংক ১১ জন, ২০২০ৰ জৰিয়তে ইয়াৰ অস্তাবিত প্ৰকল্পসমূহৰ বাবে এনভাইৰ'নমেন্টেল ক্লিয়াৰেন্দৰ হেতৃ সন্মতি লাভ কৰিছে - নিউ উমৰাংছু লাইমন্ত ন মাইন (মাইনিং লীজ এলেকা ৪১৭.৫০ হেক্টৰ), লগতে লাইমষ্টন উৎপাদন ক্ষমতা ৭.৭৭ মিলিয়ন টপিএ, ট'প-ছ'ল ০.৩৫ মিলিয়ন টিপিএ, ছাব প্লেড ৩.৮৭ মিলিয়ন টিপিএ আৰু আ'বি/ৱেইষ্ট ৩.৩৯ মিলিয়ন টিপিএ (মুঠ খনন ১৫.৩১ মিলিয়ন টিপিএ) লগতে ২×১০০০টিপিএইচ ক্ৰান্তাৰ, গাঁও-নিউ উমৰাংচং মানসনা চানাএ পনাও ২০০০ চনা পাৰহত ভাৰখা, নাত পৰা বুল টেহছিল-উমৰাংছু, জিলা- ডিমা হাছাও (উত্তৰ কাভাৰ হিল্ছ), অসম । ইচি লেটাৰৰ এটা কপি ৰাজিকে প্ৰদুষণ নিয়ন্ত্ৰণ বোৰ্ড, অসম আৰু পৰিবেশ, বন আৰু জলবায় পৰিবৰ্তন মন্ত্ৰালয়ৰ বেৰুছাইট

ইয়াকে লৈ দুয়োৰে মাজত সন্ধি হয় সংঘাত এই সংঘাতৰ পৰিণতিত ছান্ধামে মন্ত্ৰমাৰ ডিঙি চেপি হত্যা কৰে আৰু কাৰ্যৰীয়া জীয়ান্ডবলীত পেলাই দিয়ে। এই ঘটনা ছান্দামক গ্ৰেপ্তাৰ কৰাৰ পাছতহে আহে পোহৰলৈ। উল্লেখ্য যে যোৱা ৫ জুনৰ পৰা হঠাৎ মন্ত্ৰমা মোমায়েকৰ ঘৰলৈ বুলি ওলাই অহাৰ পাছৰে পৰা ৰহস্যজনকভাৱে সন্ধানহীন হোৱাত মঞ্জমাৰ ভাত জিয়াবৰ ৰহমানে স্থানীয় বৰঘাট আৰক্ষী চকীত এখন এজাহাৰ দাখিল কৰে আৰু এই এজাহাৰৰ ভিন্তিত অনুসন্থান চলাই হত্যাকাৰী গ্ৰেমিক ছাদ্দামক গ্ৰেপ্তাৰ কৰে অৱশেষত আৰক্ষীৰ জিম্মাত থকা ভাদ্ধামে হত্যাৰ কথা স্বীকাৰ কৰাত আৰক্ষীয়ে সহায় লয় এছডিআৰএফৰ। সোমবাৰে বিশ্বলি

জীয়াভৰলীত এছ

আমাৰ বিশেষ খবৰ, আমাৰ তেজপুৰ, ১৬ জন ঃ তেজপুৰ চহৰৰ সমীপরতী শিঙিতলী অঞ্চলত সংঘটিত এক চত্তাকাণ্ডই সমগ্র অঞ্চলটোতে ব্যাপক চাঞ্চল্যৰ সৃষ্টি কৰে। জানিব পৰা মতে শিঙিতলীৰ চমেদ আলী আৰু চমলা খাতনৰ ২৬ বছৰীয়া কন্যা মন্ত্ৰমা খাতনক ভাল পাইছিল একেখন গাঁৱৰৈ আব্দুৰ মহাচৰ পত্ৰ তথা পেছাত ৰাজমিন্দ্ৰী ছাদ্দাম হছেইনে। আনকি দুয়োৰে মাজত আইনী বিবাহো সম্পন্ন হৈছিল। দুই সন্তানসহ প্রথমা পত্নী থকা ছান্দামে কিছদিনৰ পৰ্বে মঞ্জমাক লৈ গৈছিল যদিও প্রথমা পত্নী থকাত মঞ্জ্মা ঘূৰি আহিছিল মাতৃগৃহলৈ। ইয়াৰ মাজতে মন্ত্ৰমা অন্তঃসন্থা হয়। মৃত্যুৰ পূৰ্বে হয় মাহৰ অন্তঃসন্ধা মঞ্জুমাই সেয়ে প্ৰেমিক ছান্দামৰ পৰা বিচাৰিলে পত্নীৰ মৰ্যাদা।

# ফজল হকক সুঁৱৰি বৰনগৰ প্ৰেছক্লাবৰ শোকসভা

, **সৰভোগ, ১৬ জুন** ঃ কালি বৰপেটাৰোডত এক পথ দুৰ্ঘটনাত পতিত হৈ ওবাহাটীৰ চিকিৎসালয়ত মৃত্যু ঘটা বৰনগৰ প্ৰেছ ক্লাবৰ বিত্ত সম্পাদক, প্ৰাক্তন সাংবাদিক, নতুন সাহিত্য পৰিষদৰ বৰনগৰ শাখাৰ উপ-সভাপতি তথা চকচকা চন্দ্র শর্মা ছোৱালী হাইস্কলন্ অৱসৰপ্ৰাপ্ত শিক্ষক ফজল হকৰ প্ৰতি অদ্ধা জনাই আজি সৰভোগৰ নিভিয়া ক্লাবৰ কাৰ্যালয় কক্ষত এক শোকসভা অনুষ্ঠিত কৰা হয়। সন্ধিয়া হয় বজাত ক্লাবৰ সভাপত্তি অনুষ্ঠিও কৰা হয়। গাৰ্ব্যয় হয় বজাও প্লথনৰ প্ৰভাগত প্ৰবীগ কুমাৰ ৰয়ৰ সভাপতিত্বত অনুষ্ঠিত শোকসভাত প্ৰথমে প্ৰয়াত সাংবাদিকুগৰাকীৰ প্ৰতিচ্ছবিৰ সন্মুখত বন্তি প্ৰস্থলন কৰে ক্লাবৰ উপদেষ্টা তবানন্দ পাঠক আৰু সভাপতি প্ৰবীণ ৰয়ে। তাৰ পাছতে সভাত উপস্থিত থকা

আৰু নীতিশ ৰন্ধন পাটগিৰি উপস্থিত থাকে। সভাৰ শেষত এক মিনিট মৌনতা অৱলম্বনেৰে তেওঁৰ প্ৰবি শ্ৰদ্ধান্তলি জ্ঞাপন কৰা হয়। ইপিনে আজি গুৱাহাটী চিকিৎসা মহাবিদ্যালয়ত মৰণোত্তৰ পৰীক্ষা সম্পন্ন কৰাৰ হকৰ মৃত্যু বৰনগৰ প্ৰেছক্লাবৰ বাবে এক অপুৰণীয

সমূহ সদসাই তেওঁৰ প্ৰতি ঋদ্ধাঞ্চলি জনাই বন্তি প্ৰজ্বলন কৰে। সভাৰ উদ্দেশ্য ব্যাখ্যা কৰে ক্লাবৰ সম্পাদক পুলেন কুমাৰ দাসে। সভাত তেওঁৰ স্বৃত্তি আৰু বৰনগৰ সমাজ জীৱনলৈ আগবঢ়াই যোৱা অৱদানৰ কথা সুঁৱৰি কেইবাজনেও বক্তব্য ৰাখে। নিউকি, স্পষ্টবাদী আৰু যুক্তিশীল মনোভাবেৰে তেওঁ প্ৰায় এটা দশক জুৰি নতুন দৈনিক কাকতত সাংবাদিকতা কৰিছিল। প্ৰাক্তন জৱ নেতা, যুৱ সংগঠক তথা ইলোৰা বিজ্ঞান মঞ্চৰ সদসা ক্ষতি। আজিৰ শোক সভাত বৰনগৰ প্ৰেছ ক্লাবৰ উপ

পাছত তেওঁৰ মতদেহ সৰভোগৰ চকাচকাস্থিত বাসগৃহলৈ লৈ অনা হয়। সন্ধিয়া সাত বজাত তেওঁৰ জানাজা সম্পন্ন কৰা হয়। ইফালে ফজলু হকৰ মৃত্যুত গভীৰ শোক প্ৰকাশ কৰে বিশিষ্ট বামপৰ্ছী নেতা তথা প্ৰাক্তন বিধায়ক হেমেন দাস, প্ৰাক্তন সাংসদ তথা বিধায়ক উদ্ধর বর্মন আৰু মনোৰঞ্জন তালুকদাৰে সভাপতি গ্রুৱজ্যোতি দাস আৰু প্রাণজিৎ ৰয়, সহকাৰী সম্পাদিকা প্রীতিযা গোস্বামী, সদস্য ৰাছল দেৱ দাস

# ভাৰতৰ ছাত্ৰ ফেডাৰেচনৰ বৰপেটা জিলা সম্পাদক হৰ্য দাস আদি কৰি বিভিন্নজনে শোক প্ৰকাশ কৰে। চৰকাৰীভাৱে সংৰক্ষণৰ আহ্বান চন্থলীয়া ভাতৃদ্বয়ৰ গহপুৰৰ গিমিৰিত সংৰক্ষিত অৱস্থাত ৰূপকোঁৱৰৰ আৰামী চক<mark>ী</mark>



আমাৰ খবৰ, কলাবাৰী, ১৬ জন ঃ প্রথম অসমীয়া কথাছবি 'জয়মতী'ৰ জনক, সুন্দৰৰ পূজাৰী, ৰূপকোঁৱৰ জ্যোতিপ্ৰসাদ আগৰৱালাই বহা এখন কাঠৰ আৰামী চকী নিজ বাসগহত সুদীৰ্ঘ বছৰ ধৰি আটোমটোকাৰীকৈ ৰক্ষণ কৰি ৰাখিছে গহপুৰ মহকুমাৰ গিমিৰিৰ প্ৰতিষ্ঠিত ব্যৱসায়ী ভাতৃদ্বয় ৰাজু চন্থলীয়া আৰু উদয় চন্থলীয়াই।

ৰূপকোঁৱৰ জ্যোতিপ্ৰসাদ আগৰৱালাৰ কৰ্মস্থলী আছিল বৰ্তমানৰ গহপুৰ মহকুমাৰ ভোলাগুৰি চাহ বাগিচা ভোলাগুৰি চাহ বাগিচাত সেই সময়ত জ্যোতিপ্ৰসাদ আগৰৱালাই আৰম্ভ কৰিছিল প্ৰথম অসমীয়া কথাছবি জয়মতী'ৰ নিৰ্মাণৰ কাম। কথাছবি নিৰ্মাণৰ বাবে সা-সৰঞ্জামৰ সৰবৰাহ ত থা অভি নেতা-অভি নেত্রী অনা a from 20

বিনিময

মোৰাৰকাৰ বাসগতত থকা উজ কাঠৰ আৰামী চকীখনত জিৰণি লোৱাৰ লগতে ৰাইজৰ লগত মত ক ৰিছিল। কেৰল জ্যোতি প্ৰসাদ আগৰৱালাই বহাৰ ৰাবে ৰখা উক্ত চকীখন পাছত কশৰদেউ মোৰাৰকাৰ তিনি পুত্ৰ দামোদৰ মোৰাৰকা, শ্যাম সুন্দৰ মোৰাৰকা আৰু সজল মোৰাৰকাই TATA WARREN AS TO ATTAC olane.

কাঠৰ আৰামী চকীখন সযঁত 🗗 সংৰক্ষণ কৰি বাখিছে। এই ক্ষেত্ৰ<mark>ত</mark> জনতাৰ শিল্পীগৰাকীয়ে বহা উ<mark>ত্ত</mark> istation w

চকীখনো চন্থলীয়া ভাতৃত্বয়ে লা<mark>ত</mark> কৰে। মোৰাৰকা পৰিয়ালৰ পৰা ল<mark>া</mark>ত কৰা চকীখন সন্দৰ্ভত সকলো কথ জানিব পাৰি চন্থলীয়া ভাতৃ ৰং<mark>য</mark> ৰূপকোঁৱৰ জ্যোতি গুসাদ আগৰৱালাৰ আনৃতি বিজড়িত উজ

## — NATIONAL THE ASSAM TRIBUNE, GUWAHATI 3 US hands over 1st shipment of 100 ventilators to India

International Space University's tributes to Sushant Singh Rajput

MUMBAI, June 16: The International Space University (ISU) in France has paid homage to Sushant Singh Rajput in a statement, saying the news of the actor's death was "deeply saddening".

Rajput was found dead in his Bandra apartment on Sunday. The official Twitter handle of ISU on Monday tweeted how Rajput was supposed to visit the campus last year but was unable to due to scheduling conflict. "We are deeply saddened by the dramatic news on the death of well known Indian actor Sushant Singh Rajput. Mr Singh Rajput was a believer and strong supporter of STEM education and was following ISU on social media. He had even accepted an invitation to visit ISU's central campus in the summer of 2019 but other agenda priorities prevented him from travelling to Strasbourg," the statement by the university read.

ISU paid condolences to Rajput's family and friends, saying the actor's memory will "remain among his thousands of followers across India and all over the world".

Rajput had enrolled at Delhi Technical University (DTU) in 2003, which was then known as Delhi College of Engineering, but left the course to pursue his showbiz dreams.

As part of his research for the film Chanda mama dur ke, he also visited the National Aeronautics and Space Administration in 2017. Rajput had stayed in NASA to train for his role as an astronaut for the film, which was eventually shelved. The actor also owned a Meade 14" LX600 telescope. - PTI

### VACANCY

Reputed & Leading group company requires experienced Administrative Assistant, Logistics Officer, Store keeper, Store Assistant and Sales & Marketing Officer in the field of manufacturing industry for Assam / Guwahati. Please email your Bio-data with expected Salary through Email Id: msecopmany@gmail.com

### **PUBLIC NOTICE**

This is to inform that M/s Calcom Cement India Ltd. (a subsidiary of Dalmia Cement (Bharat) Ltd.), Regd. Address: Ani Plaza-II, 4th Floor, ABC, G.S.Road, Guwahati, Kamrup, Assam 781005, has been accorded the Environmental Clearance for its proposed project -New Umrangshu Limestone Mine (Mining Lease area - 417.50 Ha), with Limestone Production Capacity of 7.77 Million TPA, Top-Soil 0.35 Million TPA, Sub grade 3.87 Millior TPA and OB/Waste 3.39 Million TPA (Total Excavation 15.38 Million TPA) along with 2x1000 TPH Crusher at Village- New Umrangshu, Tehsil - Umrangshu, District - DimaHasao (North Cachar Hills), Assam, by Ministry of Environment, Forest & Climate Change (MoEFCC), Govt. of India vide F.No. J-11015 202/2011-IA II (M) dated 11th June. 2020. A copy of the EC lette is available with the State Pollution Control Board, Assam and web site of the Ministry of Enviror ent, Forest and Climat Change (www.parivesh.nic.in).

Sd/- Authorized Signatory **Calcom Cement India Limited** 

Tuesday handed over to India 100 ventilators, valued at about \$ 1.2 million, as part of President Donald Trump's offer of assistance to New Delhi in the fight against the COV-ID-19 pandemic.

US Ambassador to India Kenneth Juster handed over the first shipment of 100 ventilators to Indian Red Cross

NEW DELHI, June 16: The US on Society secretary general RK Jain at an United States by Massachusetts- ance, and service plans. event at the IRCS headquarters here.

The US government, through the US Agency for International Development (USAID), donated the first shipment of 100 brand-new, state-ofthe-art ventilators to India to assist its fight against COVID-19, the Amer-

ican Embassy said in a statement. The ventilators, produced in the

Celebrating

based Zoll Medical Corp, reflect leading-edge technology, are compact and deployable, and provide India with flexibility in treating patients affected by the virus.

USAID is also funding a comprehensive package of support, which includes accompanying equipment and medical supplies, technical assist-

Kota (Rajasthan)

This donation builds on the \$9.5 million that USAID and the US Centers for Disease Control and Prevention have committed to India in response to the pandemic, and this is helping to strengthen clinical care, disseminate essential health messages, improve disease surveillance, and more,

CAREER POINT

The Indian Red Cross said it ex-

tends its heartfelt thanks to the US government for gifting the ventilators to assist India's fight against COVID-19, the IRCS said.

An American official had said last month that the US government is planning to "donate" 200 ventilators to India as part of efforts to strengthen bilateral cooperation in the fight against the COVID-19 pandemic. - PTI

# Hefty fee forces Ambala parents to look for govt schools

AMBALA, June 16: Facing in the beginning of the year. financial problems due job loss and pay cut in the wake of the coronavirus pandemic, parents in Haryana's Ambala are turning to government schools to reduce their expenses on their children's education.

Some parents said they have been paying a hefty fee but private schools are not ready to give much conces-

sion in the present situation. Private schools are not giving any relaxation in fee despite the fact that they are closed and many of the expenses which they incur in normal times are not there, said a man whose son studies in Class 7 at a private school. He said there is also uncertainty in view of the pre-

vailing situation and no one knows for how long schools will remain closed.

Another parent, whose daughter studies in Class 9, said the private company where he is employed had introduced heavy pay cut and he was finding it hard to pay fee and decided to shift his child to a government school. He said at least three to

four people known to him have lost their jobs and are looking to get their children admitted to government schools.

Another parent, Kamal Kuhis children to a private school cate. - PTI

Due to the present situation with financial constraints. I realised that it will not be possible for me to afford a hefty fee, he said, adding that he recently approached the State education department for getting his children admitted to some government school where the fee was comparatively less.

Ambala Deputy District Education Officer Sudhir Ka-Ira said in the past some time, the department has received complaints from parents that private schools are not issuing school-leaving certificates to their children.

He said many parents wanted that their children be admitted to government schools.

On Monday, according to an order issued by the Haryana's school education department, seeking admission in government schools will not require a school-leaving certificate now. Many students studying in private schools are seeking admission to government schools, an official spokesperson of the department said on Monday.

In a set of instructions issued by the department, it is mentioned that students can be admitted to a government schools even if they do not mar, said he admitted two of have a school-leaving certifi-



Annex Punjab National Bank, Sundarpur, R.G.Barua Road Tel: 9854000131, 9854000132 | www.careerpoint.ac.in





Call 7219821111 Finance partners BAJAJ visit www.bajajauto.com

\*Terms & Conditions Apply. Offer valid till 30th June, 2020. Bajaj Auto reserves the right to modify or withdraw any or all offers without prior notice. Finance at the sole discretion of financier. Subject to Credit Parameters. O HOPE BANK \*EMI amounts are indicative & may vary across financers & states. Bajaj Auto will not be held liable for any dispute arising out of or in connection with finance offer.

Authorised Dealers for Bajaj Auto Limited: GUWAHATI Adabari METAL BIKES BAJAJ 6900108002 - GUWAHATI Zoo Road METAL BIKES BAJAJ 6900108002 - GUWAHATI Zoo Road METAL BIKES BAJAJ 6900108002 - GUWAHATI BaltaJ 8811080012 - GUWAHATI G 5 Road UNNANTI BAJAJ 8811080016 - Bhetapara UNNANTI BAJAJ 6901223411 - Tezpur 5 K BAJAJ 9101757436 - Nagaon AUTO WHEELERS BAJAJ 9476732601 • Dibrugarh NANDAN BAJAJ 7002987007 • North Lakhimpur A H AUTO WORLD BAJAJ 9101356487 • Barpeta ANIRBAN BAJAJ 9365107953 • Bongaigaon CHAMPAK BAJAJ 8724025572 • Dhubri CHAMPAK BAJAJ 7577834315 • Chapaguri CHAMPAK BAJAJ 7086146365 • Jorhat HIGHWAY BAJAJ 7578009227 • Jorhat AKAASH BAJAJ 9127077001 • Golaghat HIGHWAY BAJAJ 9127077001 • Golaghat HIGHWAY BAJAJ 9127077001 • Golaghat SHYAM ANOWARA 8AJAJ 7002852130 - Hojai S.K 8AJAJ 6003367070 - Goalpara ANIR8AN 8AJAJ 7099192978 Authorised Service Dealers for Bajaj Auto Limited: Narengi 6001492016, Amingaon 9127828298 Goraimari 9864632726, Mirza 9957025244, Bijaynagar 9854030773 Katahbari 8876440292, Rangia 7002165894, Balhata 9859363903, Morigaon 7575994460, Jagiroad 9435064051, Sonapur 9954167368, Moirabari 7086804203, Udalguri 8638880926, Rowta 9101541183, Kharupetia 8399846866, Bechimari 9435782240, Dhekiajuli 8638533694, Balipara 7002097213, Rangapara 9365086290, Biswanath Chariali 8723892487, Gohpur 8638569854, Nagaon 6002136889, Hojai 9957283093, Lanka 6003639242, Howraghat 8811052765, Doomdoorna 9706034541, Margherita 9854255554, Jagun 8761071004, Chapakhowa 8822902724, Dullajan 6000877509, Dullajan 8638030789, Naharkatia 6901921950, Bandardewa 9854200283, Laluk 8011975673, Jonal 8135012810, Silapathar 6003865873, Gogamukh 6001304978, Ghilamara 8486854457, Dhakuwakhana 8011077568, Narayanpur 9678848993, Howly 9435241294, Bhawanipur 7002928986, Sarthebari 8811839980, Mandia 9954326098, Sarupeta 9435328090, Pathsala 9365361178, Tihu 94353288485, Goalpara 9954479320, Krishnai 9435120726, Mukalmua 9957879175, Salkata 9678748669, Lakhipur 8011114370, Bijni 9678862412, Bilasipara 9654041577, Gossaigaon 9435720308, Kokrajhar 8473883986, Hatsingimari 9957373929, Abhayapuri 9435113638, Gauripur 9954967344, Dergaon 6003114380, Mariani 8486794106, Titabar 8876306639, Bokakhat 9678863060, Barpathar 8011714309, Sarupathar 848666280, Amguri 7578011595, Nazira 9365728852, Demow 8822432557, Moranhat 6901808080, Moranhat 9706270293, Sonari 6001967234, Sapekhati 8638655573, Tingkhong 8011707427, Badarpur 6000413371, Kalain 7637917808, Karimganj 9435076632, Hailakandi 6000454865, Phulertol 9873556827, Mendi Pathar 8073635487, Basugaon 9706854656, Sapatgram 7002184926, Doboka 9435647786, Nalbari 8011592525, Chapar 9706931523, Rangapani 6003162452, Agomani 7002398819, Bullut Bazar 6001912050, Tamulpur 6002485132, Goreswar 9101041976, Kampur 9435225375

#### Annexure-7



Envirocon Building, I.O.C.L (AOD) New Market P.O.: Digboi, Dist.: Tinsukia, Assam – 786 171 Ph: 03751-264414, 9435008657, 8876028672 E-mail: envirocon@rediffmail.com

ISO 9001:2015 Certified ISO 45001:2018 Certified

ON ENVROCON

Rev. No.: 00

# Format No.: ENV/R/TR/19/AA-01

### AMBIENT AIR QUALITY TEST REPORT

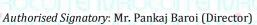
ULR No.	NA	VIACO	1 ci macon ci
Report No.	ENV/TR/DCNEL/DMH/23-24/A-04	Issue Date	27/09/2023
Order No.	4556001700/236	Order Date	09/09/2023
Report Issued To	DALMIA CEMENT (NORTH EAST) LIMITED	VROCOL	1 ENVROCON EI
Report Issued To	Jamunanagar-16 Kilo, Umrangshu, Dist Dima Haso (N. C. Hills), Assa	m - 788931	

Sample Ref.	No.:	DCNEL/2023/A-1209/01	Sample Source:	On Main Haul Road I Culvert No. 1	Vear	Weather Condition	1:	Clear & Calm	
Date of Sam	pling:	12.09.2023	Sample Receipt Date:	16.09.2023	n enl	Instrume Used:	nt	FPS, RDS & Gaseous Attachment	
Analysis Star Date:	rt	19.09.2023	Analysis End Date:	27.09.2023	n en	Sampled	By:	Bidyut Kalita, Envirocon	
			JROCOF	EST RESULTS					
Sl. No.	1EI	Parameters	Rocon	Test Method	Resul	lts	Unit	s Limits*	
1.	Partic	culate Matter (size less than 2	.5 μm) or PM <sub>2.5</sub>	IS 5182 (Part 24)	36.4	BOU	μg/m	1 <sup>3</sup> 60 (24 Hours Averag	
2.	Partic	culate Matter (size less than 1	0 μm) or PM <sub>10</sub>	IS 5182 (Part 23)	63.7		μg/n	1 <sup>3</sup> 100 (24 Hours Averag	
3.	Sulph	ur Dioxide (as SO <sub>2</sub> )	IBOCOD	IS 5182 (Part 2)	7.2	BOO	μg/n	1 <sup>3</sup> 80 (24 Hours Averag	
- 4. O	Nitro	gen Dioxide (as NO2)	Rocon	IS 5182 (Part 6)	8.9	ROO	μg/n	1 <sup>3</sup> 80 (24 Hours Averag	
9(5.00	Ozone	$e(as 0_3)$	JiRocon	CPCB Guidelines	BDL [MD]	L: 1.0]	μg/n	1 <sup>3</sup> 180 (1 Hour Average	
R(6.()	Lead	(as Pb)	<b>J</b> ROCON	IS 5182 (Part 22)	BDL [MDL	.: 0.01]	μg/n	1.0 (24 Hours Averag	
7.	Carbo	on Monoxide (as CO)	Rocon	IS 5182 (Part 10)	BDL [MDL	.: 0.01]	mg/n	n <sup>3</sup> 4.0 (1 Hour Average	
8.	Ammo	onia (as NH <sub>3</sub> )	HOCON	CPCB Guidelines	BDL [MD]	L: 5.0]	μg/n	1 <sup>3</sup> 400 (24 Hours Averag	
9.	Benze	ene (as C <sub>6</sub> H <sub>6</sub> )	Pocon	CPCB Guidelines	BDL [MDL	.: 0.01]	µg/n	1 <sup>3</sup> 5.0 (Annual Average	
10.	Benzo	o(a)Pyrene (as BaP) - Particul	at <mark>e</mark> Phase Only	CPCB Guidelines	BDL [MD]	L: 0.1]	ng/n	1.0 (Annual Average	
11.	Arsen	nic (as As)	Rocon	CPCB Guidelines	BDL [MDL	.: 0.01]	ng/n	n <sup>3</sup>	
12.	Nicke	l (as Ni)	JROCON	CPCB Guidelines	BDL [MDL	.: 0.01]	ng/n	n <sup>3</sup> 20 (Annual Average	

NA: Not Applicable, BDL: Below Detectable Limit, MDL: Minimum

\* Limits as per G.S.R. 826(E), 16.11.2009

\*\*\*\*\*\*\*\*End of Report\*\*\*\*\*\*\*



 NOTE:
 1. Results reported are valid at the time of and under the prevailing conditions of measurement.

 2. Results refer only to the particular parameters tested.

 3. This test report shall not be reproduced ascent in full, without the written parmission of ENVIROCON, LOCEL (AOD) New Market, Division of ENVIROCON, LOCEL (ADD) New Mark



ISO 9001:2015 Certified ISO 45001:2018 Certified

n envirocon e n envirocon e

Rev. No.: 00

# Format No.: ENV/R/TR/19/AA-01

### AMBIENT AIR QUALITY TEST REPORT

ULR No.	NA	MINOCOL	1 ci maconte		
Report No.	ENV/TR/DCNEL/DMH/23-24/A-05	Issue Date	27/09/2023		
Order No.	4556001700/236	Order Date	09/09/2023		
Report Issued To	DALMIA CEMENT (NORTH EAST) LIMITED				
Report issued to	Jamunanagar-16 Kilo, Umrangshu, Dist Dima Haso (N. C. Hills), Assa	m - 788931			

Sample Ref. I	No.:	DCNEL/2023/A-1209/02	Sample Source:	On Main Haul Road M Weigh Bridge	lear New	Weather Condition		Clear & Calm
Date of Samp	oling:	12.09.2023	Sample Receipt Date:	16.09.2023	n enl			FPS, RDS & Gaseous Attachment
Analysis Star Date:	ther	19.09.2023	Analysis End Date:	27.09.2023	n en	Sampled	By:	Bidyut Kalita, Envirocon
			JROCOF	EST RESULTS				
Sl. No.	le	Parameters	Rocon	Test Method	Resu	lts	Unit	s Limits*
1.	Partic	culate Matter (size less than 2	.5 μm) or PM <sub>2.5</sub>	IS 5182 (Part 24)	34.	1	μ <mark>g</mark> /n	n <sup>3</sup> 60 (24 Hours Averag
2.	Partic	culate Matter (size less than 1	0 μm) or PM <sub>10</sub>	IS 5182 (Part 23)	57.	6	μg/n	n <sup>3</sup> 100 (24 Hours Averag
3.	Sulph	nur Dioxide (as SO2)		IS 5182 (Part 2)	8.1	BOC	µg/n	n <sup>3</sup> 80 (24 Hours Averag
H-4. ()	Nitro	gen Dioxide (as NO <sub>2</sub> )	Rocon	IS 5182 (Part 6)	9.4	ROC	μg/n	n <sup>3</sup> 80 (24 Hours Averag
	Ozon	$e(as O_3)$	JROCON	CPCB Guidelines	BDL [MD	DL: 1.0]	μg/n	n <sup>3</sup> 180 (1 Hour Average
86.0	Lead	(as Pb)	<b>VROCON</b>	IS 5182 (Part 22)	BDL [MD	L: 0.01]	μg/n	n <sup>3</sup> 1.0 (24 Hours Averag
7.00	Carbo	on Monoxide (as CO)	JROCON	IS 5182 (Part 10)	BDL [MDI	L: 0.01]	mg/r	n <sup>3</sup> 4.0 (1 Hour Average
8.	Amm	onia (as NH <sub>3</sub> )	ROCON	CPCB Guidelines	BDL [MD	0L: 5.0]	µg/n	n <sup>3</sup> 400 (24 Hours Averag
9.	Benze	ene (as $C_6H_6$ )	Jiporon	CPCB Guidelines	BDL [MD	L: 0.01]	μg/n	n <sup>3</sup> 5.0 (Annual Average
10.	Benzo	o(a)Pyrene (as BaP) - Particul	ate Phase Only	CPCB Guidelines	BDL [MD	DL: 0.1]	ng/n	n <sup>3</sup> 1.0 (Annual Average
11.	Arser	nic (as As)	Rocon	CPCB Guidelines	BDL [MDI	L: 0.01]	ng/n	n <sup>3</sup> 6.0 (Annual Average
12.	Nicke	el (as Ni)	JROCON	CPCB Guidelines	BDL [MDI	L: 0.01]	ng/n	n <sup>3</sup> 20 (Annual Average

NA: Not Applicable, BDL: Below Detectable Limit, MDL: Minimum

\* Limits as per G.S.R. 826(E), 16.11.2009

\*\*\*\*\*\*\*\*End of Report\*\*\*\*\*\*\*

Authorised Signatory: Mr. Pankaj Baroi (Director)

NOTE: 1.F

E: 1. Results reported are valid at the time of and under the prevailing conditions of measurement.
2. Results refer only to the particular parameters tested.
2. This test report shall not be reproduced event in full without the written permission of ENVIROCON LOCE (AOD) New Market



ISO 9001:2015 Certified ISO 45001:2018 Certified

n envirocon e n envirocon e

Rev. No.: 00

# Format No.: ENV/R/TR/19/AA-01

### AMBIENT AIR QUALITY TEST REPORT

ULR No.	NASSONATIONSSONATIONSSONATION	MACCO	1 CI MINUCUIT
Report No.	ENV/TR/DCNEL/DMH/23-24/A-06	Issue Date	27/09/2023
Order No.	4556001700/236	Order Date	09/09/2023
Report Issued To	DALMIA CEMENT (NORTH EAST) LIMITED	VROCOL	TENVROCON
Report Issueu To	Jamunanagar-16 Kilo, Umrangshu, Dist Dima Haso (N. C. Hills), Assa	am - 788931	

Sample Ref. I	No.:	DCNEL/2023/A-1209/03	Sample Source:	On Haul Road Inside Near View Point	The Mines	Weather Conditio		Clear	r & Calm	
Date of Samp	0	12.09.2023	Sample Receipt Date:	16.09.2023	n enl	Instrume Used:			FPS, RDS & Gaseous Attachment	
Analysis Star Date:	her	19.09.2023	Analysis End Date:	27.09.2023	n en/	Sampled	By:	Bidy	ut Kalita, Envirocon	
			JROCOF	EST RESULTS						
Sl. No.	le	Parameters	ROCOL	Test Method	Resu	lts	Uni	its	Limits*	
1000	Partic	culate Matter (size less than 2	.5 μm) or PM <sub>2.5</sub>	IS 5182 (Part 24)	28.	3	μg/	m <sup>3</sup>	60 (24 Hours Averag	
2.	Partic	culate Matter (size less than 1	0 μm) or PM <sub>10</sub>	IS 5182 (Part 23)	52.4	4	μg/	m <sup>3</sup>	100 (24 Hours Averag	
3.	Sulph	ur Dioxide (as SO <sub>2</sub> )	IBOCOD	IS 5182 (Part 2)	6.2	BOC	μg/	m <sup>3</sup>	80 (24 Hours Averag	
4.	Nitro	gen Dioxide (as NO <sub>2</sub> )	Rocon	IS 5182 (Part 6)	8.3	ROC	μg/	m <sup>3</sup>	80 (24 Hours Averag	
5.0	Ozone	e (as 0 <sub>3</sub> )	Jirocon	CPCB Guidelines	BDL [MD	DL: 1.0]	μg/	m <sup>3</sup>	180 (1 Hour Average	
6.	Lead	(as Pb)	<b>JROCON</b>	IS 5182 (Part 22)	BDL [MD]	L: 0.01]	μg/	m <sup>3</sup>	1.0 (24 Hours Averag	
7.00	Carbo	on Monoxide (as CO)	JROCON	IS 5182 (Part 10)	BDL [MDI	L: 0.01]	mg/	′m³	4.0 (1 Hour Average	
8.	Amm	onia (as NH <sub>3</sub> )	ROCON	CPCB Guidelines	BDL [MD	0 <mark>L:</mark> 5.0]	μg/	m <sup>3</sup>	400 (24 Hours Averag	
9.	Benze	ene (as $C_6H_6$ )	Poron	CPCB Guidelines	BDL [MDI	L: 0.01]	μg/	m <sup>3</sup>	5.0 (Annual Average	
10.	Benzo	o(a)Pyrene (as BaP) - Particul	at <mark>e</mark> Phase Only	CPCB Guidelines	BDL [MD	0L: 0.1]	ng/	m <sup>3</sup>	1.0 (Annual Average	
11.	Arser	nic (as As)	Jisocon	CPCB Guidelines	BDL [MD]	L: 0.01]	ng/	m <sup>3</sup>	6.0 (Annual Average	
12.	Nicke	l (as Ni)	JROCON	CPCB Guidelines	BDL [MDI	L: 0.01]	ng/	m <sup>3</sup>	20 (Annual Average	

NA: Not Applicable, BDL: Below Detectable Limit, MDL: Minimum

\* Limits as per G.S.R. 826(E), 16.11.2009

\*\*\*\*\*\*\*\*End of Report\*\*\*\*\*\*\*

Authorised Signatory: Mr. Pankaj Baroi (Director)

NOTE:

**FE:** 1. Results reported are valid at the time of and under the prevailing conditions of measurement.
2. Results refer only to the particular parameters tested.
2. This test ensure the line the mean decode ensure in full with extinct the particular of FNULPOCON LOCK (AOD) New Market.



ISO 9001:2015 Certified ISO 45001:2018 Certified

n enviroconi

Rev. No.: 00

# Format No.: ENV/R/TR/19/AA-01

### AMBIENT AIR QUALITY TEST REPORT


ULR No.	NA	MACCO	1 a macorre
Report No.	ENV/TR/DCNEL/DMH/23-24/A-07	Issue Date	27/09/2023
Order No.	4556001700/236	Order Date	09/09/2023
Report Issued To	DALMIA CEMENT (NORTH EAST) LIMITED	VROCOL	n envrocon er
Report issued to	Jamunanagar-16 Kilo, Umrangshu, Dist Dima Haso (N. C. Hills), Assa	m - 788931	

Sample Ref.	No.:	DCNEL/2023/A-1309/01	Sample Source:	Near Culvert No. 2		Weather Condition		Clear	& Calm	
Date of Sam	pling:	13.09.2023	Sample Receipt Date:	16.09.2023	IL EU/				FPS, RDS & Gaseous Attachment	
Analysis Star Date:	rt	19.09.2023	Analysis End Date:	27.09.2023	n enl	Sampled	By:	Bidyu	ıt Kalita, Envirocon	
			JROCOF	EST RESULTS						
Sl. No.	16	Parameters	ROCOL	Test Method	Resul	ts	Uni	ts	Limits*	
1.	Partic	culate Matter (size less than 2	.5 μm) or PM <sub>2.5</sub>	IS 5182 (Part 24)	27.8	HOC	μg/	m <sup>3</sup>	60 (24 Hours Averag	
2.	Partic	culate Matter (size less than 1	0 μm) or PM <sub>10</sub>	IS 5182 (Part 23)	50.5	BOX	μg/	m <sup>3</sup>	100 (24 Hours Averag	
3.	Sulph	ur Dioxide (as SO <sub>2</sub> )		IS 5182 (Part 2)	BDL [MD]	L: 5.0]	μg/	m <sup>3</sup>	80 (24 Hours Averag	
4.	Nitro	gen Dioxide (as NO <sub>2</sub> )	Rocon	IS 5182 (Part 6)	BDL [MD]	L: 5.0]	μg/	m <sup>3</sup>	80 (24 Hours Averag	
105.00	Ozone	$e(as 0_3)$	<b>J</b> ROCON	CPCB Guidelines	BDL [MD]	L: 1.0]	μg/	m <sup>3</sup>	180 (1 Hour Average	
6.	Lead	(as Pb)	<b>J</b> ROCON	IS 5182 (Part 22)	BDL [MDL	.: 0.01]	μg/	m <sup>3</sup>	1.0 (24 Hours Averag	
7.	Carbo	on Monoxide (as CO)	Rocon	IS 5182 (Part 10)	BDL [MDL	.: 0.01]	mg/	m <sup>3</sup>	4.0 (1 Hour Average	
8.	Ammo	onia (as NH <sub>3</sub> )	HOCON	CPCB Guidelines	BDL [MD]	L: 5.0]	μg/	m <sup>3</sup>	400 (24 Hours Averag	
9.	Benze	ene (as C <sub>6</sub> H <sub>6</sub> )	iporon	CPCB Guidelines	BDL [MDL	: 0.01]	μg/	m <sup>3</sup>	5.0 (Annual Average	
10.	Benzo	o(a)Pyrene (as BaP) - Particul	ate Phase Only	CPCB Guidelines	BDL [MD]	L: 0.1]	ng/	m <sup>3</sup>	1.0 (Annual Average	
11.	Arsen	nic (as As)	IROCOR	CPCB Guidelines	BDL [MDL	: 0.01]	ng/	m <sup>3</sup>	6.0 (Annual Average	
12.	Nicke	l (as Ni)	JROCON	CPCB Guidelines	BDL [MDL	: 0.01]	ng/	m <sup>3</sup>	20 (Annual Average	

NA: Not Applicable, BDL: Below Detectable Limit, MDL: Minimum

\* Limits as per G.S.R. 826(E), 16.11.2009

\*\*\*\*\*\*\*\*End of Report\*\*\*\*\*\*\*



C

1. Results reported are valid at the time of and under the prevailing conditions of measurement.

Authorised Signatory: Mr. Pankaj Baroi (Director)

NOTE:

2. Results refer only to the particular parameters tested.



ISO 9001:2015 Certified ISO 45001:2018 Certified

Rev. No.: 00

Annexure-8

Format No.: ENV/R/TR/19/SW-01

### SURFACE WATER TEST REPORT

ULR No.	NA	ind macor	1 ci minocor		
Report No.	ENV/TR/DCNEL/DMH/23-24/SW-01	Issue Date	27/09/2023		
Order No.	4556001700/236	Order Date	09/09/2023		
Report Issued To	DALMIA CEMENT (NORTH EAST) LIMITED				
Report Issued To	Jamunanagar-16 Kilo, Umrangshu, Dist Dima Haso (N. C. H	lills), Assam - 788931			

Sample Ref	. No.: DCNEL/2023/SW- 1509/01	Sample Source:	Amrang S <mark>e</mark> asonal Nala		Sample Type:	Surfac	ce Water	
Date of Sampling:	15.09.2023	Sample Receipt Date:	16.09.2023		Sample Quantity:	2 L		
Analysis Sta Date:	art 19.09.2023	Analysis End Date:	25.09.2023		Sampled By:	Bidyu	yut Kalita, Envirocon	
		<b>NVROCOF</b>	TEST RESULTS					
Sl. No.	Parameters	Test Method	Results	Units	Acceptable I	Limit*	Permissible Limit in the Absence o Alternate Source	
1.	Colour	IS 3025 (Part 4)	29	PCU	5	-	15	
2.	Odour 🖕	IS 3025 (Part 05)	Odourless	a rer n	Agreeab	le	Agreeable	
3.	pH M CONS	IS 3025 (Part 11)	6.74		6.5 - 8.5	5 5 1	No Relaxation	
4.	Total Suspended Solids	IS 3025 (Part 17)	61	mg/l	<b>JROCON</b>	EN	<b>IROCON</b>	
5.	Total Dissolved Solids	IS 3025 (Part 16)	127	mg/l	500	60	2000	
6.	Conductivity	IS 3025 (Part 14)	218	0.00	in the second	-	innen	
7.	Dissolved Oxygen	IS 3025 (Part 38)	<b>5.</b> 6	mg/l	necon		NI NOCOL IN	
8.	Biochemical Oxygen Demand	IS 3025 (Part 44)	2	mg/l	NHOCOLI	113	Rocon	
9.	Chemical Oxygen Demand	IS 3025 (Part 58)	19	mg/l	<b>JROCON</b>	(EN	JROCON!	
10.	Oil and Grease	IS 3025 (Part 39)	BDL[MDL:4.0]	mg/l	(BOCCO	60	(BOCOD)	
11.	Free Residual Chlorine	IS 3025 (Part 26)	BDL[MDL:0.01]	mg/l	0.2	201	• 1	
12.	Total Hardness (as CaCO <sub>3</sub> )	IS 3025 (Part 21)	6.5	mg/l	200	-	600	
13.	Calcium (as Ca)	IS 3025 (Part 40)	8 00	mg/l	75	611	200	
14.	Magnesium (as Mg)	IS 3025 (Part 46)	2 00	mg/l	30	(C)	100	
15.	Iron (as Fe)	IS 3025 (Part 53)	0.031	mg/l	0.3	EN	No Relaxation	
16.	Ammonical Nitrogen (as N)	IS 3025 (Part 34)	3.2	mg/l	incon	200	incon	
17.	Total Kjeldahl Nitrogen	IS 3025 (Part 34)	12	mg/l	1 acon	Sel 1	1 and the	
18.	Free Ammonia (as NH <sub>3</sub> )	IS 3025 (Part 34)	0.4	mg/l	NHOCOLI	ED	Rocon	
19.	Nitrate Nitrogen	IS 3025 (Part 34)	5.6	mg/l	/BOCOD	En	BOCOD	

NA: Not Applicable, BDL: Below Detectable Limit, MDL: Minimum Detectable Limit

\* Limits as per IS 10500:2012



Authorised Signatory: Mr. Pankaj Baroi (Director)

NOTE:

Results reported are valid at the time of and under the prevailing conditions of measurement.
 Results refer only to the particular parameters tested.



Format No.: ENV/R/TR/19/N-01

Envirocon Building, I.O.C.L (AOD) New Market P.O.: Digboi, Dist.: Tinsukia, Assam – 786 171 Ph: 03751-264414, 9435008657, 8876028672 E-mail: envirocon@rediffmail.com

Annexure-9

ISO 9001:2015 Certified ISO 45001:2018 Certified

IT ENVIROCO

Rev. No.: 00

# NOISE LEVEL TEST REPORT

ULR No.		NA					
Report No	0.	ENV/TR/DCNEL/DM	H/23-24/N-01	HOCOTE	Issue Date	27/09	/2023
Order No.	00 E	4556001700/236	IN ROCON ENV	ROCONE	Order Date	09/09	/2023
Report Is	sued To		' (NORTH EAST) LIMITED lo, Umrangshu, Dist Dima Ha	so (N. C. Hills), Assa	am - 788931		N/ROCO
Sample Type:     Ambient Noise     Category of Ar       Sound Meter Used:     SL-4030/Lutron		Category of Area/Zone:	Industrial Area	Date of Monit	oring:	12.09.2023	
		กมี่สุดดอก คณ	Sampled By:	Bidyut Kalita, H	Enviroco	n	
1000	00.00	n increa	TEST RESU	JLTS	a lance	0.21	n incore
Sl. No.		Locations		ime Duration	Test Metho	d	Result Leq dB (A)
1.	Near Kali	Mandir		Day Time	IS 9989 (RA 20	020)	53.6
2.	Near Weig	ghbridge		Day Time	IS 9989 (RA 20	020)	60.2
3.	View Poin	t Mine	EN/ROCON EN/	Day Time	IS 9989 (RA 20	020)	47.2
4.	CCR Build	ing	INBOCON ENV	Day Time	IS 9989 (RA 20	020)	61.4
5.	Near Shiv	Temple	in noncolum	Day Time	IS 9989 (RA 20	020)	59.7
6.	Near Disp	ensary		Day Time	IS 9989 (RA 20	020)	52.8
7.	Crusher	WROCOLLE	IN ROCOLLENV	Day Time	IS 9989 (RA 20	020)	74.2
8.	Cooler Sec	ction	IN/BOCON (IN/	Day Time	IS 9989 (RA 20	020)	81.5
9.	Near RAB	H BOCODO	invisor on inv	Day Time	IS 9989 (RA 20	020)	72.4
10.	Near Coal	Mill 🗧		Day Time	IS 9989 (RA 20	020)	70.5
11.	Compress	or Room	IN ROCOLLEIN	Day Time	IS 9989 (RA 20	020)	73.5
12.	Raw Mill	NROCON	INVROCON (INV	Day Time	IS 9989 (RA 20	020)	74.1
13.	Kiln Area	NUISOCOO A	เกมโลกกักกา เกม	Day Time	IS 9989 (RA 20	020)	74.9
<b>14.</b>	Landing S	ilo 💼		Day Time	IS 9989 (RA 20	020)	<b>79.1</b>
15.	Near Pre I	Heater	INHOCOLLEN	Day Time	IS 9989 (RA 20	020)	78.6
16.	Near Culv	ert No. 1	INVIROCON (INV	Day Time	IS 9989 (RA 20	020)	56.5
17.	New View	Point Mine	:กมูโลดติดกา (กม	Day Time	IS 9989 (RA 20	020)	43.8
<b>18.</b>	Near New	Weigh Bridge		Day Time	IS 9989 (RA 20	020)	58.7
19.	Near Culv	ert No. 2		Day Time	IS 9989 (RA 20	020)	61.2

NA: Not Applicable

Limit :

	Limit in dB (A) L <sub>eq</sub>				
Category of Area/ Zone	Day Time	Night Time			
Industrial Area	75 75	70			
Commercial Area	65 - 00	<b>55 10</b>			
Residential Area		45			
Silence Zone	50 50	40			

M

\*\*\*\*\*\*\*\*\*\*\*End of Report\*\*\*\*\*\*\*

Authorised Signatory: Mr. Pankaj Baroi (Director)

NOTE:

Results reported are valid at the time of and under the prevailing conditions of measurement.
 Results refer only to the particular parameters tested.



Format No.: ENV/R/TR/19/N-01

Envirocon Building, I.O.C.L (AOD) New Market P.O.: Digboi, Dist.: Tinsukia, Assam – 786 171 Ph: 03751-264414, 9435008657, 8876028672 E-mail: envirocon@rediffmail.com

ISO 9001:2015 Certified ISO 45001:2018 Certified

Rev. No.: 00 🖉

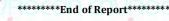
### NOISE LEVEL TEST REPORT

ULR No.	SPI 1.SI	NA	The second second second second	The second read		1.54	
Report No	0.0116	ENV/TR/DCNEL/DMH	/23-24/N-02	U EL MIROCOLLEL		27/09/2023	
Order No.	ON S	4556001700/236	<b>NVROCON ENV</b>	ROCONE	Order Date	09/09	/2023
Report Issued To		DALMIA CEMENT (NORTH EAST) LIMITED Jamunanagar-16 Kilo, Umrangshu, Dist Dima Haso (N. C. Hills), Assam - 788931					
Sample Type:		Ambient Noise         Category of Area/Zone:         Industrial Area			Date of Monit	oring:	12.09.2023
Sound Meter Used:		SL-4030/Lutron	NIROCON ENV	Sampled By:	Bidyut Kalita, Enviroco		n) BOCO
1000	00.00	nuine coo c	TEST RESU	JLTS	n incore	0.20	n incorr
Sl. No.		Locations		ime Duration	Test Metho	d	Result Leq dB (A)
1.	Near Kali	Near Kali Mandir		Night Time	IS 9989 (RA 2020)		53.6
2.	Near Weighbridge		I W HOLEN I SI W	Night Time	IS 9989 (RA 2020)		60.2
3.	View Point Mine		<b>INFOCOLETY</b>	Night Time		020)	47.2
4.	CCR Building		NUBOCON (INV	Night Time		020)	61.4
5.	Near Shiv Temple		autocoo tou	Night Time		020)	59.7
6.	Near Dispensary		TA TO COL 1 ST IN	Night Time	IS 9989 (RA 20	)20)	52.8
7.	Crusher		UNHOCOLLEUN	Night Time		020)	74.2
8.	Cooler Section		OVBOCOD (OV	Night Time		)20)	81.5
9.	Near RAB	H	avisoron tav	Night Time	IS 9989 (RA 20	)20)	72.4
10.	Near Coal	Mill 🖕	IN RECEIPTING IN	Night Time	IS 9989 (RA 20	)20)	70.5
11.	Compress	or Room	INHOCOLLEUN	Night Time	IS 9989 (RA 20	020)	73.5
12.	Raw Mill	N/ROCON E	NVROCON ENV	Night Time	IS 9989 (RA 20	020)	74.1
13.	Kiln Area	ามอกกกล	กมโลกกักก (กม	Night Time	IS 9989 (RA 20	020)	74.9
<b>14.</b>	Landing S	ilo 🍙	INTERCOLLET IN	Night Time	IS 9989 (RA 20	020)	79.1
15.	Near Pre I	Heater	INHOCOLLEUN	Night Time	IS 9989 (RA 20	020)	78.6
16.	Near Culv	ert No. 1	<b>NVROCON ENV</b>	Night Time	IS 9989 (RA 20	020)	56.5
17.	New View	Point Mine	กมูโลกะกุก (กม	Night Time	IS 9989 (RA 20	)20)	43.8
<b>18.</b>	Near New	Weigh Bridge		Night Time	IS 9989 (RA 20	020)	58.7
19.	Near Culv	ert No. 2	IMPOCOLLEIN	Night Time	IS 9989 (RA 20	020)	61.2

NA: Not Applicable

#### Limit :

HOCOLEUNHO	Limit in dB (A) L <sub>eq</sub>				
Category of Area/ Zone	Day Time	Night Time			
Industrial Area	75 75	70			
Commercial Area	65	<b>55</b>			
Residential Area					
Silence Zone	50	40			



Authorised Signatory: Mr. Pankaj Baroi (Director)

RO

NOTE:

1. Results reported are valid at the time of and under the prevailing conditions of measurement.2. Results refer only to the particular parameters tested.

Annexure-10



Serving the nation since 1919

Report of

## Scientific Study at New Umrangshu Limestone mine, Calcom Cement India, Limited, a subsidiary of Dalmia Cement Bharat Limited

By

Dr G S P Singh,

Dr C S Singh,

Prof. Sanjay K Sharma, and

**Dr N Kishore** 



**Department of Mining Engineering** 

**Indian Institute of Technology** 

Banaras Hindu University, Varanasi 221005

This report is meant for the exclusive internal use of your organization. It should neither be published in full or part by your organisation or staff nor it should be shared with a third party except for official use. It should not be communicated or circulated to outside agencies except to concerned Government departments. IIT BHU reserves the right to publish the results of this research for the benefit of the mining & rock engineering fraternity.

July 2023

### Content

SI. No	Content	Page #
	Executive Summary	5
1.0	Introduction	11
2.0	Geo-mining Details	12
3.0	Study of Physico-mechanical Properties	19
4.0	Petrographic and Mineralogical Studies	26
5.0	Numerical Model Formulation	44
6.0	Stability Assessment and Design of Optimally Safe Highwall Slopes	45
6.1	Stability analysis of the slope section proposed for the first year	45
6.2	Stability analysis of the slope section proposed for the second and	48
	third years	
6.3	Stability analysis of the slope section proposed for the fourth and	50
	fifth year	
6.4	Ultimate Pit Slope	51
7.0	Design of External Dump Slope	52
8.0	Effect of Blast-Induced Loading on Stability of Slopes	53
9.0	Effect of Rain on Stability of Slopes	54
10.0	Assessment of Slope Instability Risk	60
11.0	Study of the Method of Working	61
12.0	Provision of Embankment	63
13.0	Suitable Method of Slope Stability Monitoring	65
13.1	Suggested Slope Monitoring Approach	68
13.2	Suggested Failure Prediction Methods	70
13.3	Critical Limit for Failure of Dump and Benches	74
14.0	Conclusion and Recommendation	76
	Acknowledgement	80
	Reference	81
	Annexure 1	83

### **Executive Summary**

The management of Calcom Cement India Limited entrusted the work of Scientific Study of the New Umrangshu Limestone mine vide its PO Number 4556001064/149 Dated 03.11.2022 to the Department of Mining Engineering, IIT (BHU). The scope of the project comprised the following:

### Part A: Geo-technical, Petrographic, Mineralogical and Dump density tests

- Testing for determination of Specific gravity, Density, Compressive Strength, Shear Strength, Shear Modulus, Young's Modulus, Poisson's Ratio, Angle of Internal Friction of intact rock specimen
- Particle size analysis & compaction, Drained & Undrained Cohesion, Consistency Limits, Natural & Saturated unit weight for dump material
- Petrographic and mineralogical studies and the bulk density test

### Part B: Hydrological Study for the mine and the Design of Pit and Dump Slopes

- Design of operating Pit slope including the height, angle and width of benches for depth of working varying from 70-100m
- Design of the ultimate pit slope
- Design of the 30m high dump

A field visit was conducted by the project team to assess the condition on-site and collection of pertinent data from the mine under study to meet the above objectives of the project. Based on the understanding of field investigation and data provided by the mines, the stability condition of the open pit high wall and dump slopes has been carried out. The geo-technical tests of dump material samples collected from

different dump locations were conducted at the Department of Civil Engineering, IIT (BHU), following standard test procedures.

The database of the geo-technical property of intact strata, as determined at the Rock Mechanics Laboratory of the Department of Mining Engineering, IIT (BHU) Varanasi was used after appropriate downgrading for the stability analysis of pit slopes. All the numerical modelling studies were done on extremely high-end Dell Precision workstations, which run on  $24 \times 7$  basis to meet the various technical and operational requirements of the project. The suggested method of working has been worked out based on machine specifications and other geo-mining information provided by the mine.

Based on the findings of the field visit, analysis of data provided by the mine and the study conducted in the laboratory, the following conclusions and recommendations may be inferred in this project:

- (i) The laboratory testing results of limestone samples and overburden, as provided by the mine, are compiled in Table 5. The bulk density of the intact rock samples varies from 2460-2640 kg/m<sup>3</sup>, while the UCS of the specimens varies from 21.42 - 32.7 MPa. The tensile strength of the rock varies from 2.05 - 3.55 MPa.
- (ii) The cohesive strength of the rock varies from 6.19 8.58 MPa, while the shear strength varies from 9.3 - 17.8 MPa. The angle of internal friction varies from 30 - 36°. The Young's modulus of rock varies from 2.4 - 4.05 GPa while the Poisson's ratio ranges from 0.21 - 0.24. The shear modulus of the rock varies from 0.97 - 1.66 GPa.
- (iii) The laboratory study of the dump sample collected from the New Umrangshu mine shows an OMC of 16.3% with a maximum dry density (MDD)

of 1.74t/m<sup>3</sup>. The cohesive strength and friction angle were 0.60MPa and 32°. The grain size analysis of the sample revealed 14% of clay, 36% of silt, 47% of sand and 3% of gravel as its representative constituent.

- (iv)The petrographic and mineralogical studies of the samples provided by the mine are given in Table 9. The Lower ferruginous limestone sample contained grey-coloured fine to medium-grained minerals, slightly hard in nature. Finegrained calcite was the major constituent. Fine to medium-grained groundmass consisted of micro and macro fossils. It also contained some amount of quartz, dolomite and opaque minerals.
- (v) The Upper ferruginous limestone sample contained fine to medium-grained, grey colour and slightly hard minerals. The fossils were also visible in the hand specimen. The sample contained fine-grained calcite. Fine to medium-grained groundmass consisted of micro and macro fossils. It also had some amount of quartz and dolomite. The opaque minerals were less in comparison to lower ferruginous limestone.
- (vi)The shaly limestone sample contained medium to coarse-grained, grey colour hard minerals. The sample contained fine-grained calcite. Fine to mediumgrained groundmass consisted of micro and macro fossils. It also included some amount of quartz and dolomite. The opaque minerals were more in comparison to samples of Lower and Upper ferruginous limestones.
- (vii) The sample of shaly Upper ferruginous limestone was medium to coarsegrained, grey in colour and hard. The fossils were also visible in the hand specimen. The sample contained fine-grained calcite. Fine to medium-grained groundmass consisted of micro and macro fossils. It also included some amount of quartz and dolomite. The opaque minerals were more in comparison to Lower and Upper ferruginous and shaly limestone samples.

- (viii) The sample of cement-grade limestone was fine-grained, whitish-grey in colour and hard in nature. The fossils were visible in the hand specimen. The sample contained calcite more dominantly. Fine to medium-grained groundmass consisted of micro and macro fossils. It also contained a small amount of dolomite, quartz and opaque minerals.
- (ix) The sample of 'rejects' was medium to fine-grained, grey in colour and hard in nature. The fossils were visible in the hand specimen. The sample contained calcite. Fine to medium-grained groundmass consisted of micro and macro fossils. It also contained a small amount of dolomite, quartz and opaque minerals.
- (x) The 'Rejects red colour' sample was fine-grained, slightly brick in colour and hard in nature. It contained calcite along with dolomite, quartz and opaque minerals. The opaque minerals were more in comparison to dolomite and quartz. The fine-grained groundmass consisted of microfossils.
- (xi) The Cement Grade Limestone (Old Mine) sample was fine-grained, grey in colour and hard in nature. It contained calcite as the most dominating mineral. Dolomite, quartz and opaque minerals are also observed in small amounts. The fine-grained groundmass consisted of micro and macro fossils.
- (xii) The operating pit slope at a depth of 70 100 m and the ultimate pit slope as planned by the mine for the working depth of 70-100m have adequate stability with FoS of 2.06-3.42 for acceptable safety in the mine working. Hence, it has a low risk of long-term instability under dry conditions. A similar result is noted for long-term average rain fall as well. However, the slope structures are vulnerable to instability when exposed to short-term intensive rain fall. Hence, it is critically important to manage the inflow of rainwater

inside the mine by adopting proper drainage and water diversion strategy to minimise the impact.

- (xiii) An embankment of 162 m length, 60 m width and 8.67 m height is proposed to provide a physical barrier and avoid inundation due to inadvertent ingress of water from the seasonal nallah to the open pit while approaching its ultimate depth.
- (xiv) The stability of the slope is extremely sensitive to undercutting at the toe of the benches and blast-induced ground vibration. Hence, suitable measures of controlled blasting need to be taken on a regular basis to ensure that the ground vibration induced during blasting does not trigger instability of jointed rock blocks in the nearby benches due to the dynamic loading.
- (xv) The modelling study confirmed that the stability of the open pit slope is highly sensitive to short-term heavy rain fall. It is recommended to adopt all possible measures for proper management of rainwater to mitigate its adverse effect on the stability of the open pit slope in the mine.
- (xvi) As per the specification of HEMMs deployed in the mine, the maximum bench height should not be more than 10.8m. The width of the benches should not be less than 10m in general.
- (xvii) The optimal safe design of a 30m high dump slope can be achieved by maintaining the maximum slope angle not exceeding 50°. However, the base of the dump slope should be almost flat and free from any interface to ensure that the dump does not undergo failure along its base at any point in time.
- (xviii) Proper drainage arrangements should be provided along the periphery of the dump base to avoid any accumulation of rainwater.
- (xix) The short-term mining plan of the mine should ensure that the movement of the face is not aligned in the direction of the true dip of the

major joint sets prevailing in a given patch of the mine. Adoption of better mining practices in terms of avoidance of undercut, effective control of blasting induced ground vibration and management of rain water are also required for the safe performance of operating and ultimate pit slopes in the mine.

- (xx) The instrumentation scheme as suggested in this study, should be implemented for monitoring the stability of dump and open-pit slopes in the mine. Special emphasis should be given to the targeted slope sections of the high wall and dump slopes for mitigating failure hazards.
- (xxi) The mine should arrange for trend analysis of the displacement data to obtain the displacement rate (mm/hour). A code of conduct/SoP should be developed by the mine for utilising the slope monitoring results for assessing the TLV and mitigating the risk of slope instability during the actual mining operation.
- (xxii) The mining operation should be so planned and executed that the geometry of the high wall and its individual benches suffer minimum deviation from their recommended design. Any significant deviation, particularly in terms of the slope angle, height and width of benches, should be rectified at the earliest possible opportunity.

## Scientific Study at New Umrangshu Limestone mine, Calcom Cement India, Limited, a subsidiary of Dalmia Cement Bharat Limited

#### 1.0 Introduction

The management of Calcom Cement India Limited (a unit of Dalmia Cement (Bharat) Limited awarded a consultancy project to the Department of Mining Engineering, IIT (BHU) Varanasi through its PO No. 4556001064/149 dated 03.11.2022. The main objective of the work was as follows:

Part A: Geo-technical, Petrographic, Mineralogical and Dump density tests

• Testing for determination of Specific gravity, Density, Compressive strength, Shear strength, Shear modulus, Young's modulus, Poisson's ratio, Angle of internal friction of intact rock specimen

• Particle size analysis & compaction, Drained & Undrained Cohesion, Consistency Limits, Natural & Saturated unit weight for dump material

• Petrographic and mineralogical studies and the bulk density test

Part B: Hydrological Study for the mine and the Design of Pit and Dump Slopes

• Design of operating Pit slope including the height, angle and width of benches for depth of working varying from 70-100m

- Design of the ultimate pit slope
- Design of the 30m high dump

The project team visited the mine in January 2023 to develop familiarity with the prevailing condition and collect the samples from the mine site. All the overburden, orebody and dump material samples were provided by the mine and tested at IIT

(BHU) laboratories. This report encompasses the outcomes of the laboratory tests and numerical modelling studies accomplished in this work to meet the project requirements.

#### 2.0 Geo-mining Details

The New Umrangshu Limestone mine (Fig. 1, Annexure 1) is located near the village – New Umrangshu, District – Dima Hasao (N. C. Hills), Assam. It is situated on the Eastern side of the Umrangshu-Lanka road at a distance of about 5 km from the New Umrangshu basti, which is about 12 km from the Umrangshu township. The mine has a leasehold area of 417.5 hectares with a mineable reserve of 162.56 million tonnes.

The planned production of the mine is 1.5 million tonnes per year. The minimum and maximum RL at the surface is 265m and 420m, respectively. The limestone belt constitutes the SE flank of the Shillong plateau comprising of small flat-topped hillocks with elevations varying from 580 - 840 m above MSL. A mantle of soil and decomposed weathered rock, ranging in thickness from 0.5 - 4.0 m, covers most of the area. Limestone beds are exposed along the Amrang nalla following the lithological sequence shown in Table 1.

The general geology of the lease area reveals the occurrence of 0-6m thick shale and sandstone formation followed by two layers of limestone: The top limestone horizon is 16-32.9m thick while the bottom limestone horizon is 49-52m thick, separated by intermediate 5.1-10m thick layer of shale. The top limestone has the presence of shale bands, while the bottom limestone is cement grade. Sandstone rock forms the base of the bottom limestone horizon.

Litho Type	Thickness Range (m)
Kopili Shale Sandstone alternation	0-54.0 (variable)
Top limestone horizon (inferior)	16.0-32.9 (variable)
Shale	5.1-10.0 (mostly 6m)
Bottom limestone horizon (Cement grade)	49.0-52.0 (mostly 50m)
Basal Sandstone	Not proved

Table 1. Lithographic units in the New Umrangshu mine

The annual precipitation of around 1539 mm (Table 2) and 40-90% relative humidity occurs in the area. The minimum annual rainfall is 1285mm, while the maximum is 2189mm. The rainfall is mostly distributed between July and September, with about 90% of the annual rainfall being received from June to September. The months of July and August receive the maximum rain. The year-to-year variation of annual rainfall is not very large. Because of high rainfall in the region, the upper ridges have undergone heavy denudation leaving a thick mantle of highly weathered zone all along the slope. The inter-banding of ferruginous, Siliceous and Calcareous shale and sandstone further accentuated differential weathering.

The Amrang nallah flows through the central part of the block in the South-Eastern direction dividing the area into two separate zones. In the Northern part of the leasehold area, a tributary of the Amrang nallah, flowing North to South, joins the nallah creating a separate zone in the North-Western part. On the Eastern side of the nallah, the land rises from 260m to 430m, while on the Western side, it rises from 270m to 420m. Thus, the Amrang nallah, with its tributary, broadly subdivides the limestone-bearing area into Eastern, Western and Northern sectors.

Year	Total rainfall, mm
2011	1584
2012	1482
2013	1451
2014	1417
2015	1326
2016	1768
2017	2189
2018	1359
2019	1533
2020	1285
Average	1539

Table 2. Annual rainfall in New Umranshu mine

The drainage of the area is collected through many small nallas discharging in the Amrang and Langyen nallas. Both these nallas join in the South - Eastern side of the area near the Langyen basti and flow in the SE direction in the name of Langyen nalla, which ultimately flows in the Kopili river, which controls the master drainage of the region. The water level of these nallas rises considerably from the bottom for a short period of heavy rains. The annual precipitation of rainfall varied from 1500-2000mm, averaging 1673mm. About 90% of the rainfall occurs from June to September, while July and August have the maximum rainfall.

Based on the understanding of field investigation, it was concluded that the accumulation of water in the mine was mainly due to the seasonal nallah, flowing rise to dip through the middle of the mine. The physical observation of the adjacent mine also revealed that the water table was not encountered in the pit depth of 100 m. Hence, deployment of any geophysical method for specific delineation of the

hydrological condition of the mine was not required. Instead, considering the surface topography, seasonal rain fall and precipitation characteristics at the base of the mine sump, the mine should focus on the estimation of the sump size and pump capacity with due consideration of the presence of the seasonal nallah on the water surcharge and its effect on the make-up of mine water for an appropriate drainage planning.

The limestone mine is characterised by formation strike along NNE-SSW in conformity with the regional trend. The dip is in-between 2 - 4° towards SE. Because of the low dip of strata, the outcrops of lithological units are in conformity with the surface contour pattern. The deposit is generally free from any major structural disturbance.

Mechanised opencast mining has been taken up to extract the limestone with the use of drill machine, excavator and dumper for drilling, loading and transportation of overburden and the mineral. The ultimate pit limit is planned to be 7.5m from the lease boundary and 15m on either side of Amrang nallah. The planned maximum bench height is 10m, while the bench width is 20-25m at the operating stage and 10m at the closing stage. The planned slope angle of individual benches is 85°. The overall slope angle of the ultimate pit slope is planned to be 45°. The haul roads will have a gradient of 1 in 16 and 15m in width. The mine is using wagon drill machine of 115mm diameter along with excavators of 3.3 m<sup>3</sup> and tippers of 40 t capacity to meet the planned production. ANFO with cap-sensitive explosive is being used for primary fragmentation, while the hydraulic rock breaker has been deployed for secondary fragmentation as per the approved mining plan.

Fig. 2 shows the stratigraphic section of the mine obtained at 400m intervals in theNorth-South (strike) direction. The thickness of the overburden and mineral

15

body, as encountered in these sections, are given in Table 3. The thickness of overburden varies from 8 - 59m. The upper layer of ferruginous limestone is 2-40m thick, while the lower layer of cement-grade limestone is 20-50m thick. The thickness of the inter-band between the two limestone layers varies from 3-16m.

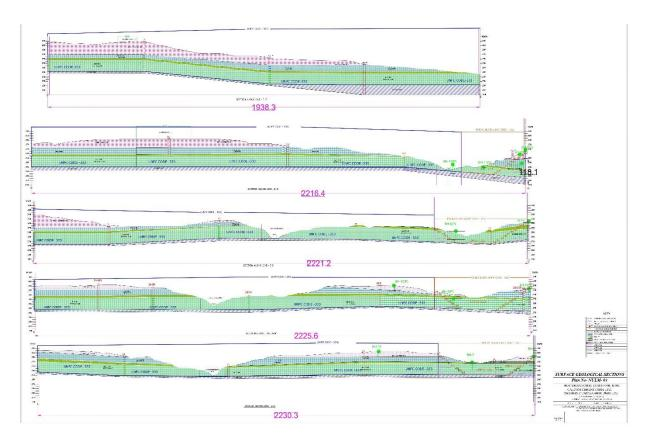


Fig. 2. Stratigraphic sections of the mine

Table 3. The thickness of	overburden and minera	l body in different sections

	Section 1		Section 2		Section 3		Section 4		Section 5	
Strata	Max	Min								
ОВ	58	0	30	0	59	0	18	0	30	8
Limestone Top	30	20	40	25	12	0	30	0	30	2
Limestone Bottom	50	50	50	25	50	30	51	20	51	35
Band	8	8	9	3	16	3	9	6	12	3

The mine has planned to construct and operate the open pit benches as given in Table 4 (a-e) during the first five years of operation. It is noted that three OB benches are planned to be operated of 8-10 m height and 20m width along with 5-6 mineral benches of 10m height and 20m width during the first three years. The third OB bench will be formed between the upper and lower limestone horizons. In the fourth and fifth years, the mine would be working with five OB benches and six mineral benches of similar dimensions. The bench slope angle is planned to be  $85^{\circ}$ . The ultimate pit limit is to be maintained at 7.5m within the lease boundary and 15m on either side of Amrang nallah, wherein the overall slope angle will reduce to  $45^{\circ}$  with reduced bench width of 10m.

Table 4a. Planned configuration of OB and mineral benches in the first year of mine operation

Bench	Rock Type	RL, m		Height,	Bench slope	Bench
#		From	То	m	angle, °	width, m
1	OB	393	385	8	85	20
2	OB	385	375	10		
3	limestone	375	365	10		
4	limestone	365	355	10		
5	limestone	355	345	10		
6	OB	345	335	10		
7	limestone	335	325	10		
8	limestone	325	315	10		

Table 4b. Planned configuration of OB and mineral benches in the second year of mine operation
--

Bench	Rock Type	RL, m		Height,	Bench slope	Bench
#		From	То	m	angle, °	width, m
1	OB	405	395	10	85	20
2	OB	395	385	10		
3	limestone	385	375	10		
4	limestone	375	365	10		
5	limestone	365	355	10		
6	OB	343	335	8		
7	limestone	335	325	10		
8	limestone	325	315	10		
9	limestone	315	305	10		

Bench	Rock Type	RL, m		Height,	Bench slope	Bench
#				m	angle, °	width, m
		From	To			
1	OB	405	395	10	85	20
2	OB	395	385	10		
3	limestone	385	375	10		
4	limestone	375	365	10		
5	limestone	365	355	10		
6	OB	343	335	8		
7	limestone	335	325	10		
8	limestone	325	315	10		
9	limestone	315	305	10		

Table 4c. Planned configuration of OB and mineral benches in the third year of mine operation

Table 4d. Planned co	onfiguration of OB	and mineral t	penches in the f	ourth year o	f mine operation

Bench	Rock Type	RL, m		Height,	Bench slope	Bench
#				m	angle, °	width, m
		From	To			
1.	OB	413	405	8		
2.	OB	405	395	10	85	20
3.	OB	395	385	10		
4.	OB	385	375	10		
5.	limestone	375	365	10		
6.	limestone	365	355	10		
7.	limestone	355	345	10		
8.	OB	343	335	8		
9.	limestone	335	325	10		
10.	limestone	325	315	10		
11.	limestone	315	305	10		

Table 4e. Planned configuration of OB and mineral benches in the fourth year of mine operation

Bench	Rock Type	RL, m		Height,	Bench slope	Bench
#				m	angle, °	width, m
		From	To			
1.	OB	413	405	8		
2.	OB	405	395	10	85	20
3.	OB	395	385	10		
4.	OB	385	375	10		
5.	limestone	375	365	10		
6.	limestone	365	355	10		
7.	limestone	355	345	10		
8.	OB	343	335	8		
9.	limestone	335	325	10		
10.	limestone	325	315	10		
11.	limestone	315	305	10		

#### 3.0 Study of Physico-mechanical Properties

The mine was required to provide NX size cylindrical core samples of ore and host rocks as per the mutually agreed mandate, for evaluation of the physico-mechanical properties. Later, it was found that the core samples kept in the mine premise had been vertically split and, thus, were not suitable for the laboratory tests. Hence, the project team requested the mine official present at the site to provide field representative rock blocks to meet the requirement. Table 5 shows the test results of the eight rock samples as provided by the mine for laboratory studies.

The new Umrangshu mine is in the process of constructing an external dump of 30m in height. The grain size distribution of the overburden dump sample was done by sieve analysis following IS:2720 Part 4. About 1000 gm of the sample was oven dried for 24 hours. The oven-dried dump soil was washed with water on the 75-micron sieve. Dump soil retained on the sieve was again dried and used in the sieve analysis. The sieve arrangement was made such that the coarser sieve was above the finer sieve and the pan below the finest sieve. The entire assembly of the sieve was placed on the sieve shaker and was covered properly. The dump soil retained on each of the sieves was weighed.

The findings of grain size analysis of the dump sample are shown in Fig. 3. It shows 14% of clay (particle size less than 0.002mm). The silt content (particle size >0.002mm but <0.075mm) was 36%. The percentage content of sand (>0.075mm but less than 4.75mm) was 47. Similarly, the gravel content (particle size >4.75mm but less than 20mm) was 3%. The sand was the major constituent in the sample.

Sample #	1	2	3	4	5	6	7	8
Rock type	Lower Ferrugino us limestone	Upper Ferruginous limestone	Shaly limestone	Shaly upper ferruginous limestone	Cement grade limestone	Rejects	Rejects red colour	Cement grade limestone
Bulk Density, kg/m³	2570	2610	2600	2580	2620	2640	2460	2620
Specific gravity	2.57	2.61	2.6	2.58	2.62	2.64	2.46	2.62
UCS, MPa	21.42	27.22	31.33	28.22	31.57	29.57	29.23	32.7
Tensile strength, MPa	2.05	2.5	3.35	2.82	3.25	3.05	2.85	3.55
Cohesive strength, MPa	6.19	7.55	8.17	7.83	8.58	7.87	7.78	8.34
Shear strength, MPa	9.30	12.75	16.45	13.25	15.40	15.00	14.75	17.80
Young's Modulus, GPa	2.60	3.30	3.75	2.40	3.80	3.55	3.50	4.05
Shear modulus, GPa	1.07	1.34	1.52	0.97	1.56	1.44	1.42	1.66
Poisson's ratio	0.21	0.23	0.23	0.24	0.22	0.23	0.23	0.22
Angle of internal friction, °	30	32	35	32	33	34	34	36

Table 5. Details of rock samples and their physico-mechanical test results.

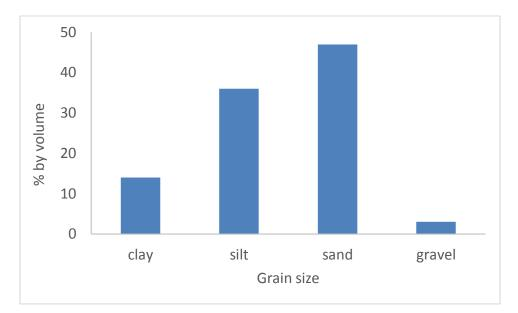


Fig. 3. Grain size distribution of the dump sample

Determination of the optimum moisture content and the corresponding value of the maximum density of the dump material is very important for a meaningful slope stability analysis using a numerical modelling study. For this purpose, The Standard Proctor Compaction test was undertaken to determine the maximum dry density (MDD) and optimum moisture content (OMC) of a given sample using the standard proctor method (IS:2720). This test determines the optimum amount of water being added with the dump in order to obtain the maximum compaction of the dump material. Maximum compaction leads to maximum dry density, and hence the deformation and strength characteristics of the dump turnout to be the best possible value.

The test apparatus consists of a cylindrical mould, collar, base plate, and rammer. The test was carried out by weighing the empty mould. The mould was fixed to the base plate, and the collar is attached to the mould. Subsequently, a thin layer of grease was applied to the inner surface of the mould and collar. The dump sample was divided into three equal parts. In the first stage, the mould was filled with one part of the soil, and it was compacted with 25 evenly distributed blows with the standard rammer. This process was repeated for the second and the third parts of the sample, taking precautions to scratch the top of the previously compacted layer with a spatula in order to avoid stratification and achieve homogeneity. Then the mould was detached (with compacted soil on it) from the base plate. After this, the weight of compacted soil along with the mould was noted. This procedure was repeated by the incremental addition of water in the sample and repeating the experiment for the measurement of its density in each case until it gets optimised. The results obtained from this test on the dump sample show OMC of 16.3% with Max. Dry Density of  $1.74 \text{ t/m}^3$ .

Figure 4 shows the plot of dry density vs. moisture content of the samples. The peak point in the ordinate direction shows the Optimum moisture content of respective samples. All the subsequent tests related to the assessment of strength properties have been conducted at the Optimum Moisture Content.

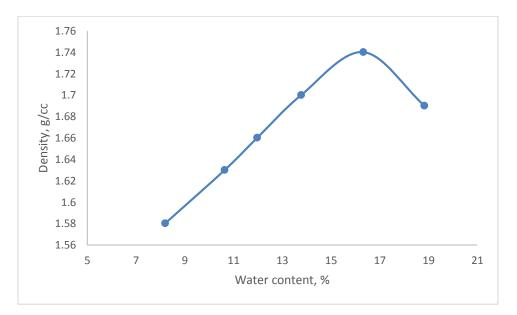


Fig. 4. Plot of water content density of the dump sample

The Tri-axial Compression test was conducted to determine the strength parameters of the given dump soil sample by unconsolidated un-drained tri-axial test following IS:2720 Part 11. The cohesive strength and the angle of internal friction were obtained by this test.

A tri-axial test is intended to provide strength data of a dump soil sample subjected to compressive stresses in three mutually perpendicular directions. The analysis is based on Coulomb's envelope combined with Mohr's Failure Criteria. A Mohr circle with  $\sigma_3$  and  $\sigma_1$  at failure represents the state of the specimen at shear. The limitations of a predetermined plane of failure, non-uniform stress distribution, inadequate control of drainage and ignoring the effects of minor principal stresses in direct shear stresses are avoided by using this test. The test specimen is subjected to the all-round pressure equal to the lateral pressure  $\sigma_3$  and the applied vertical or deviatoric stress  $\sigma_d$  such that the total vertical stress  $\sigma_1 = \sigma_d + \sigma_3$ .

For conducting the tri-axial test on dump samples, about 1000gm of dump sample was dried in an oven for 24 hours. The weight equivalent to the maximum dry density multiplied by the volume of the mould was taken. Then, water equivalent to the optimum moisture content was added in the sample and it was properly mixed. The dump sample was then put in the mould and properly compacted. The final compaction of the soil sample was done by the compaction machine. After that, the compacted soil sample was nicely taken out from the mould by unscrewing the knot. After the sample preparation, it was then tested in the triaxial testing machine. Three samples were prepared and tested following this procedure.

The sample was put in the rubber membrane using a sheath stretcher with a solid base at the bottom and a loading cap on the top. The rubber membrane was sealed on both the top and bottom with the rubber band. The sample was on the base of the triaxial cell. The tri-axial cell was then carefully put into position, checking that the plunger just rested on the top cap of the sample. The tri-axial cell was properly tightened with the screws. The steel ball was placed in the central groove of the top cap, and the tri-axial cell assembly was carefully raised just enough to touch the proving ring of the upper assembly. The tri-axial chamber was filled with water leaving some air space at the top of the cell to facilitate the escape of air. The required pressure from the compressor cylinder was maintained in the cell. The proving ring and the dial gauge reading were adjusted to zero. The motor was started, and the observations were recorded. Table 6 shows the results of the test at the different confining stresses.

Confining stress, Kg/cm2	Normal stress, Kg/cm2							
0.5	3.79							
1.0	5.73							
1.5	6.93							

Table 6. Tri-axial test result of dump sample

Mohr stress circles were plotted at normal stress intercepts  $\sigma_3$  and  $\sigma_1$ . Mohr envelopes were obtained by drawing a tangent to the Mohr's circles obtained for both samples. The intercept with Y-axis represents the cohesion, C, and the inclination with X-axis represents the angle of internal friction,  $\varphi$ . Table 7 shows the particle size and other physico-mechanical properties of the dump material of the New Umrangshu mine. The geo-technical properties of high wall for numerical modelling have been derived from Table 5. The cohesive strength (c) is calculated with the help of Equation 1.  $UCS = 2 * c * tan(\frac{\emptyset}{2} + 45)$  ... (1)

Particle size analysis	Drained cohesion	Undrained cohesion, MPa	Consistency limit	Natural unit weight, gm/cc	Saturated unit weight, gm/cc
Clay – 14%	Not tested	0.06	LL – 34%	1.74	1.95
Silt – 36%			PL – 22%		
Sand – 47%			PI – 12%		
Gravel – 3%					

Table 7. Physico-mechanical properties of dump material

The intact rock strength so estimated has been suitably downgraded to obtain longterm residual rock mass strength along the exposed surface of the pit slopes under extreme weathering conditions. The downgraded rock mass data of the high wall strata were arrived using the laboratory test data, the influence of joints and the possible strength loss under extreme weathering of different rock formations on a long terms basis. The Shear (G) and the Bulk (K) modulus of rock have been calculated from Equation 2 & 3.

$$G = \frac{E}{2*(1+\mu)} .... (2)$$
$$K = \frac{E}{3*(1-2*\mu)} .... (3)$$

Where,  $\mu$  = Poisson's ratio ( $\mu$  = 0.25)

Table 8 (a, b) shows the finally obtained parameters of the dump and highwall samples through a set of steps as illustrated above, for extracting input to the

numerical models. These data have finally been used for the numerical modelling study of selected slope structures of the mine. The rock mass data of the high wall strata were arrived using the laboratory test data, the influence of joints and the possible strength loss under extreme weathering of different rock formations on a long terms basis.

Table 8 (a). Input data for numerical modelling of dump slope structures

Sample location	Bulk Modulus, GPa	Shear Modulus, GPa	Density, kg/m³	Cohesive strength, MPa	Friction angle, °
Dump material	0.41	0.14	1740	0.06	32

Rock Layer	Bulk Modulus (GPa)	Shear Modulus (GPa)	Density (kg/m³)	Cohesive strength (MPa)	Friction angle, (°)	Dilation angle, (°)	Tensile strength (MPa)
overburden	0.22	0.25	2567	0.40	34	5	0.15
Ferruginous limestone	0.17	0.19	2587	0.36	31	5	0.12
Cement grade limestone	0.24	0.27	2620	0.43	31	5	0.17
Floor	0.22	0.25	2567	0.40	34	5	0.15


Table 8 (b). Input data for numerical modelling of high wall slope structures

### 4. 0 Petrographic and Mineralogical Studies

The study of the petrographic and mineralogical properties of all eight samples was carried out by studying the slides under a microscope for each case. Table 9 provides the outcome of this study.


SI. No	Sample	Pictorial view of the slide	Megascopic Characteristic s	Microscopic Characteristic s observed under Petrological Microscope	Remarks
1 (a)	Lower Ferruginou s Limestone		The sample is fine to medium grained, grey in colour and slightly hard in nature.	grained calcite	fossiliferrou

Table 9. Petrological and Mineralogical Study of Samples




2 (a)	Upper Ferruginou s Limestone	Opaque Possi Dolonida	The sample is fine to medium grained, grey in colour and slightly hard. The fossils are visible in hand specimen.	The sample contains fine grained calcite. Fine to medium grained ground mass consists of micro and macro fossils. It also contains	fossiliferrou
(b)		Qualty 507 m		some amount of quartz and dolomite. The opaque minerals are less in comparison to lower ferruginous limestone.	


(c)		Store       The store			
3 (a)	Shaly Limestone	Dolamite Opaque Opaque Cuertz	The sample is medium to coarse grained, grey in colour and hard.	The sample contains fine grained calcite. Fine to medium grained ground mass consists of micro and macro fossils. It also contains some amount of quartz and dolomite. The opaque minerals are	fossiliferrou




4	Shaly		The sample is	The sample	It is a
(a)	Upper		medium to	contains fine	
	Ferruginou	Quarta	coarse grained,	grained calcite.	
	s	Qualu	grey in colour		
	Limestone		and hard. The		
		Calcite	fossils are also		
		the second of the second second	visible in hand	of micro and	
			specimen.	macro fossils.	
			•	It also contains	
				some amount	
				of quartz and	
				dolomite. The	
				opaque	
				minerals are	
		500 m		more in	
(b)			-	comparison to	
				samples of	
				lower & upper	
				ferruginous	
				limestone and	
				shaly	
				limestone.	
		All I Carl Carl Carl Carl			
		A PARTY OF THE PAR			
		Carlo Martin Carlo Car			
		500 m			

(c)					
5 (a)	Cement Grade Limestone	Calcite Ouartz Forsit	The sample is fine grained, whitish grey in colour and hard in nature. The fossils are visible in hand specimen.	The sample contains calcite more dominantly. Fine to medium grained ground mass consists of micro and macro fossils. It also contains small amount of dolomite, quartz and	fossiliferrou s limestone. The opaque minerals are less as compared







6 (a)	Rejects		•	The sample	
(a)			medium to fine	contains	fossiliferrou
				calcite. Fine to	
		Delegato	colour and hard	medium	The opaque
		Opaque Molonite Calcite	in nature. The	grained ground	minerals are
			fossils are	mass consists	very less as
		CUartz A	visible in hand	of micro and	compared
			specimen.	macro fossils.	
				It also contains	except
				small amount	•
				of dolomite,	
				guartz and	
				opaque	
				minerals.	
		Fossil			
		500 m			





(c)					
7 (a)	Rejects Red Colour	Durante Durante Calcites Durante	The sample is fine grained, slightly brick in colour and hard in nature.	The sample contains calcite along with dolomite, quartz and opaque minerals. The opaque minerals are more in comparison to dolomite and quartz. Fine grained ground mass consists	It is a fossiliferrou s limestone. The opaque minerals are more as compared with all other samples.





<sup>8</sup> (a) Cement Grade Limestone (Old Mine)	The sample is fine grained, grey in colour and hard in nature.	contains	It is a fossiliferrou s limestone. The opaque minerals are less as compared with other samples.
---	--	----------	---





#### 5.0 Numerical Model Formulation

The high wall slopes were considered for slope stability analysis using Finite Difference software. The model formulation consisted of defining the slope geometry in terms of height and slope angle of individual benches, defining the constitutive model and relevant material properties of the constructional material, and setting field representative loading and boundary conditions.

The left-hand boundary was fixed at 100m from the lowermost bench, whereas the right-side boundary was placed at 200m away from the topmost bench. The thickness of the floor was taken as 50m. These boundaries were considered to satisfy the requirement of infinite elastic boundary with due consideration of the vertical and lateral extension of the slope to be modelled. Both the side boundaries were prescribed roller boundaries where only vertical settlement but no lateral movement was allowed. The bottom surface of the base was rigidly fixed in X and Y, in both directions. The models were discretised in such a way as not to have element size exceeding 1m in either direction.

The (x,y) coordinates of various benches of the slopes were mapped from the approved mine plan as well as the stratigraphic details. The left and right side boundary and the floor base were added in all the models. In all the models, a uniform discretisation scheme was adopted with a constant and uniform zone size of 1m in X and Y directions. In-house developed user-defined subroutines using 'FISH' functions were used to calculate the width and height of individual benches and update their coordinates incorporating their boundaries and the base. 'FISH' functions were also used for layer-wise formation and grouping of the dump elements. Gravity loading was done in the Mohr-Coulomb model charged with field representative data of associated parameters as given in Table 8(a) except the Cohesive strength and the tensile strength, which were prescribed a very high value

in the initial stage, obtaining an elastic solution of the model during the equilibration process. Once the unbalanced force becomes negligible, all the velocities and displacement components are set to zero, and the actual cohesion and tension values are assigned to the model, and it is rerun to obtain the final solution. An in-depth study of vital stability indicators like horizontal displacement, shear strain rate (SSR) and shear strain increment (SSI) has been done to evaluate the performance of specific slope benches as well as the overall structure. The output of the model has also been obtained in terms of its Factor of Safety.

#### 6.0 Stability Assessment and Design of Optimally Safe Highwall Slopes

The approved mining plan of the New Umransgshu mine and the borehole-based stratigraphic sections of its mining area were referred to assess the variation in the thickness of the OB and mineral body at different stages of the mine operation. The study revealed that the thickness of upper OB varies from 18 to 38 m while the thickness of parting OB varies from 8 to 10 m. The thickness of cement-grade limestone varies from 20 to 30 m, while the ferruginous limestone thickness is consistently 30m. The profile of operating slope sections for the second and third years are the same. Similarly, the slope profiles in the 4<sup>th</sup> and 5<sup>th</sup> years of the mine operation are also the same.

In consideration of the above, three slope sections have been analysed for the working of open pit slope corresponding to the slope profile of the first to fifth years.

### 6.1 Stability analysis of the slope section proposed for the first year

Fig. 5a shows the planned profile of the OB and mineral benches during the first year of mining operation. It has eight benches in total with a depth of 78m. The cement-grade limestone of 20m thickness has two benches of 10m each. A bench of 10m height has been planned in the parting between the cement-grade limestone, and the ferruginous limestone is only one. The ferruginous limestone of 30 m has three benches of 10 m in height, while the overburden of 10m in thickness has one bench. The width of each bench is 20m while the bench slope angle is 85°. Table 10 compiles the stability study results of this open pit slope structure.

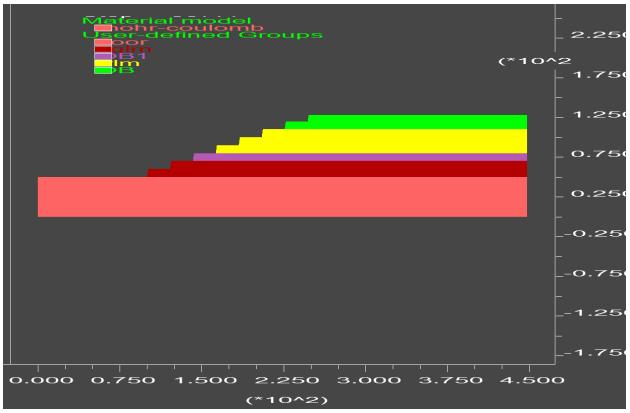


Fig. 5a. Numerical model of open pit slope planned in the first year of operation

I able I	Table 10. Stability indicators of open pit slope planned in the first year								
FoS	Maximum horizontal	Maximum shear	Maximum shear						
	displacement, m	strain rate	strain increment						
3.42	3e-3	6e-9	2.25e-4						

	Table 10. Stability	y indicators of or	en pit slope	planned in the first year	•
--	---------------------	--------------------	--------------	---------------------------	---

The Factor of Safety of 3.42, along with the maximum horizontal displacement of 3mm indicates a stable slope profile. The plot of shear strain rate (Fig. 5b) anticipates a deep-seated failure in a favourable condition that may be triggered by

tensile cracking at the topmost crest and water saturation along the potential failure surface. The indication of the onset of such failure could be anticipated in terms of shear failure at the toe of the bottom most bench and tensile failure at the crest of the top most bench (Fig. 5c). It would be critical to avoid undercutting and near parallel exposure of pre-existing rock joint planes to avoid the failure of benches in the pit.

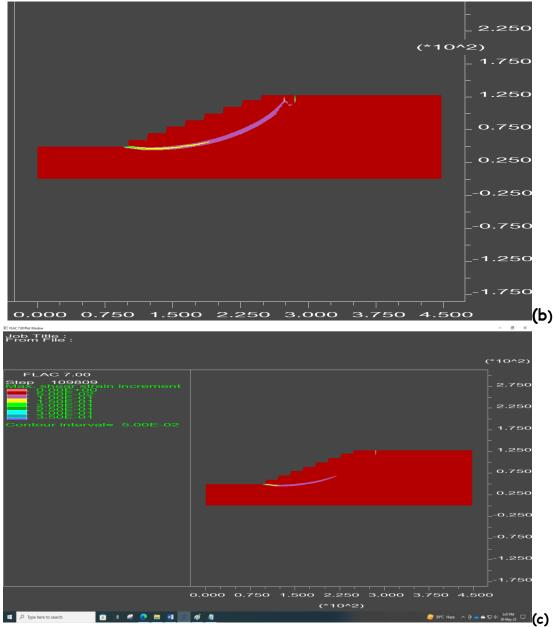


Fig. 5. Plot of plastic shear strain increment (b) and shear strain rate (c) in the open pit slope planned in the first year of operation

# 6.2 Stability analysis of the slope section proposed for the second and third years

Fig. 6a shows the planned profile of the OB and mineral benches during the second year of the mining operation. It has nine benches in total, with a total depth of 88m. The cement-grade limestone of 30m thickness has two benches of 10m each. One bench of 8m in height has been planned in the parting between the cement-grade lime stone and the ferruginous limestone. The ferruginous limestone of 20 m has two benches of 10 m in height, while the overburden of 20m thickness has two benches. The width of each bench is 20m while the bench slope angle is 85°.

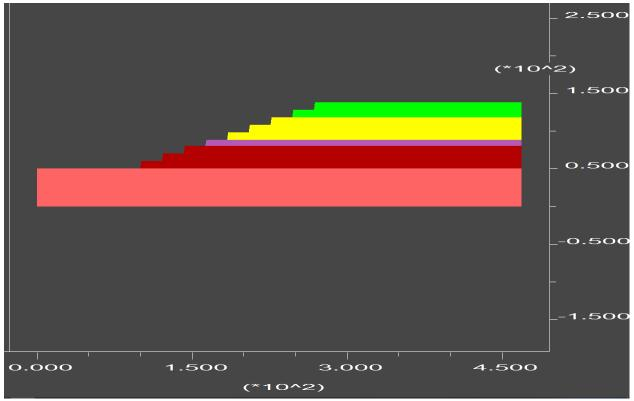


Fig. 6a Numerical model plot showing the geometry of the planned open pit slope structure in the second and third years of mine operation

The Factor of Safety of 3.29, along with the maximum horizontal displacement of 4mm, indicates a stable slope profile (Table 11). The plot of shear strain increment

(Fig. 6b) anticipates a deep-seated failure in a favourable condition that may be triggered by tensile cracking the top most crest and water saturation along the potential failure surface. The indication of the onset of such failure could be anticipated in terms of shear failure at the toe of the bottom most bench and tensile failure at the crest of the top most bench. It would be critical to avoid undercutting and near-parallel exposure of pre-existing rock joint planes to avoid the failure of benches in the pit.

Table 11. Slope stability of planned open pit slope structure in the second and third years

FoS	Maximum horizontal	Maximum shear	Maximum shear	
	displacement, m	strain rate	strain increment	
3.29	4e-3	6e-9	2.5e-4	

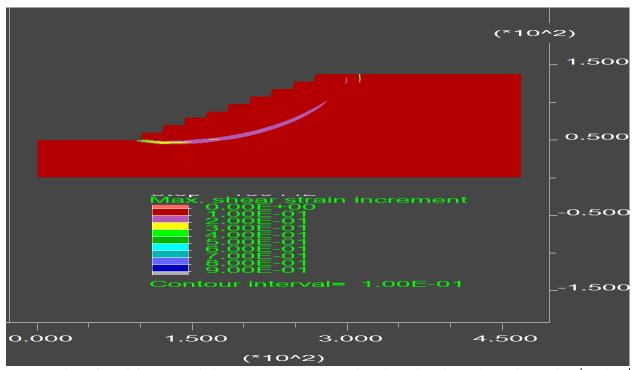


Fig. 6b. Plot of model observed shear strain increment (SSI) in the planned pit slope of 2<sup>nd</sup> and 3<sup>rd</sup> year of mine operation

# 6.3 Stability analysis of the slope section proposed for the fourth and fifth year

Fig. 7 shows the planned profile of the OB and mineral benches during the second year of the mining operation. It has 12 benches in total with a depth of 106m. The cement-grade limestone of 30m thickness has two benches of 10m each. One bench of 8m in height has been planned in the parting between the cement-grade limestone and the ferruginous limestone. The ferruginous limestone of 30 m has three benches of 10 m height, while the overburden of 38m thickness has four benches of 8-10 m height. The width of each bench is 20m while the bench slope angle is 85°. Table 12 compiles the stability study results of this open pit slope structure.

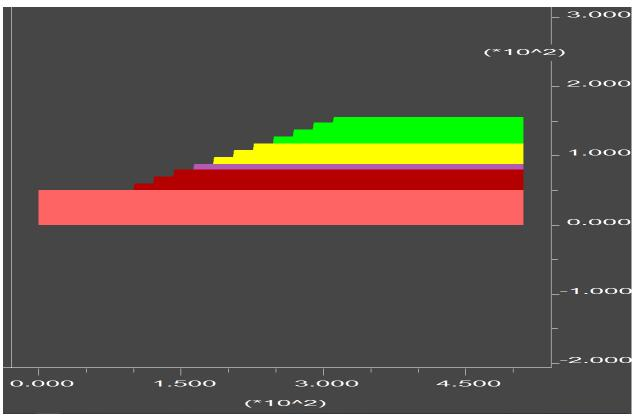


Fig. 7. Numerical model plot showing the geometry of the planned open pit slope structure in the  $4^{th}$  and  $5^{th}$  years of mine operation

operanen						
FoS	Maximum	horizontal	Maximum sh	near strain	Maximum	shear
	displacement, m		rate		strain increm	nent
3.03	7.5e-3		1e-8		4e-4	

Table 12. Stability indicators of open pit slope structure planned in the  $4^{\rm th}$  and 5th years of mine operation

The Factor of Safety of 3.03, along with the maximum horizontal displacement of 7.5mm indicates a stable slope profile. The plot of shear strain increment anticipates a deep-seated failure in a favourable condition that may initiate at the toe of the bottom most bench. The indication of the onset of such failure could be anticipated in terms of shear failure at the toe of the bottom most bench and tensile failure at the toe of the bottom most bench and tensile failure at the toe of the bottom most bench and tensile failure at the toe of the bottom most bench and tensile failure at the toe of the crest of the top most bench.

## 6.4 Stability of Ultimate Pit Slope

The ultimate pit slope of 106m depth is planned with reduced bench width of 10m as per the diagram shown in Fig. 8. It has a bench height of 10m in the Cement grade limestone and the ferruginous limestone strata. The parting strata and the overburden have bench heights of 8-10m. Table 13 compiles the stability study results of this open pit slope structure.

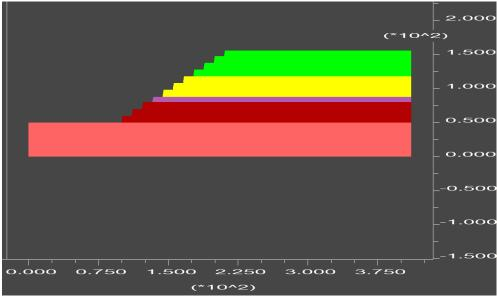


Fig. 8. Numerical model plot of the planned ultimate pit slope

Table 15. Stability parameters of the planned attitude pit slope										
FoS	Maximum	horizontal	Maximum	shear	strain	Maximum	shear			
	displacement, m		rate			strain incre	ment			
2.06	7.5e-3		5e-9			4e-4				

Table 13. Stability parameters of the planned ultimate pit slope

The Factor of Safety of 2.06, along with the maximum horizontal displacement of 7.5mm, indicates a stable slope profile. The FoS of the slope structure reduces by about 50% for the reduced bench width of 10m. However, it is still adequate enough for a satisfactory performance of the pit slope and will not cause ant functional instability.

## 7.0 Design of External Dump Slope

The New Umrangshu Limestone mine has planned for a 30m high external dump slope. The test data of dump material as given in Table 6(a) was used for the design of an optimally safe dump structure. Three experimental slope structures for a slope angle of  $30-50^\circ$  were studied to obtain the optimally safe design of the structure. The modelling showed that the FoS of the 30m dump reduced from 2.40 - 1.59 for the increase in slope angle from 30 to 50°. The study concluded that the mine could operate the 30m high dump in a single bench, maintaining a maximum slope angle not exceeding 50°. The insignificant horizontal displacement profile of the slope also confirmed the same (Fig. 9).

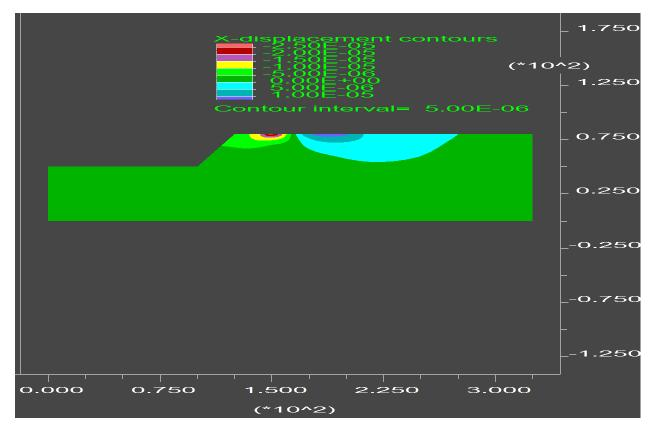


Fig. 9. Horizontal displacement profile of 30m high dump at 50° slope angle

## 8.0 Effect of Blast-Induced Loading on Stability of Slopes

The effect of near-field seismic loading induced by blasting in working benches on the open pit and dump slope has been studied for the ultimate pit as well as the external dump slope. It considers peak ground acceleration of 0.2g in horizontal directions. Accordingly, a horizontal seismic loading factor (kh) of 0.02 was initialised to calculate the resultant factor of safety. The study showed a reduced FoS of 2.85 for the fourth and fifth years of the planned bench profile. For the planned ultimate pit slope, the FoS was reduced to 2.0 under similar loading conditions. Table 14 shows the effect of blasting-induced seismic loading on the FoS of the open-pit slope.

TUDIE 14. LITECT OF U	ynunne i	ouung on	The stud	
Pit condition	FoS	under	FoS	under
	static loading		dynamic loading	
Operating pit slope	3.03		2.85	
Ultimate pit slope	2.06		2.00	

Table 14. Effect of dynamic loading on the stability of pit slopes

#### 9.0 Effect of Rain on Stability of Slopes

The presence of capillary pressure in overburden dump and high wall strata can have a big impact on the stability of its slope structure. Capillary forces hold fine particles together and can provide additional cohesion to the dump. The apparent cohesion provided by the capillary forces usually decreases as the saturation increases. While a rainfall event of low intensity and long duration may, under certain conditions, could be beneficial to the stability of the slope, a high-intensity, shortduration event may promote a buildup of saturation and induce slope failure.

The high wall section for the fourth/fifth year and the ultimate pit slopes have been studied for analysing the effect of rain fall on its stability condition. The stability of the slope has been analysed for two successive rainfall events of increasing intensity and decreasing duration. In the first stage, rain fall of 129mm/month, which is equivalent to 1579mm/year, has been considered. In the second stage, a rainfall of 438mm over three days period has been considered. These data have been arrived after analysing the last 20 years' rain fall data of the mining area. The material and fluid properties considered for this study are listed in Table 15.

Table 15. Rock and fluid properties for slope

Parameter		
Mobility coefficient of soil, m²/Pa-sec		
Porosity of material		
Density of water, kg/m <sup>3</sup>	1000	
Density of air, kg/ m³	0	
van Genuchten parameter, a	0.336	
van Genuchten parameter, b	0	
van Genuchten parameter, P <sub>0</sub> , MPa	0.015	
Modulus of water, MPa		
Non wetting fluid modulus, MPa	1	
Undrained coefficient	0	
Residual saturation	0	
Viscosity ratio		

The modelling study has been performed using the two-phase flow configuration in order to evaluate the effect of capillary pressures. The wetting fluid is water, and the non-wetting fluid is air. In the initial stage, the state of the slope under a constant, long-term background infiltration from precipitation has been considered. The steady-state saturation, q, for a given level of precipitation can be estimated by Eq. 4.

$$q = kK^w S_w \rho_{wg} \qquad \dots (4)$$

Where, k is the mobility coefficient,  $K^w$  is the relative permeability (Eq. 5),  $S_w$  is the initial saturation,  $\rho_w$  is the density of water, and g is the acceleration due to gravity. The value of a and b are determined experimentally.

$$K^{w} = S_{w}^{b} \left[ 1 - \left( 1 - S_{w}^{1/a} \right)^{a} \right]^{2}$$
...(5)

Using Eq. (4) and (5), the value of steady state saturation, Sw can be estimated. The negative initial pore pressure is calculated using Equation 6 from initial saturation and the atmospheric air pressure  $P_0$ . The typical values of a and b are taken as 0.336 and 0.6, respectively, based on some other studies reported elsewhere.

$$-P_w = P_0 [S_w^{-1/a} - 1]^{1-a} \qquad ...(6)$$

For an infiltration rate of 129mm/month (annual rain fall of 1549mm) and the property values listed in Table 15, the steady-state saturation is evaluated as 0.58, and the initial pore pressure is 38058.

This simulation is run in three stages. First, the initial steady-state flow condition is calculated for a constant infiltration rate of 129 mm/month. Then, the first rainfall event is modelled to simulate a rainfall accumulation of 1549mm over 12 months. Finally, a second rainfall event of 465 mm over three days is simulated.

Fig. 10 shows the displacement contour of the operating slope section proposed during the 4/5<sup>th</sup> year of mine life applied to the long-term rainfall event. The plot shows that the slope receives a maximum horizontal movement of 8mm. The FoS of the slope remains 3.04 in this case. However, when it is exposed to intensive rainfall of short duration (465mm in three days), the maximum horizontal movement increases to 2.5m. Fig. 11 shows the extent of the slope undergoing horizontal movement exceeding 200mm. Large-scale failure in a number of high-wall benches is evident in the operating pit in such conditions.

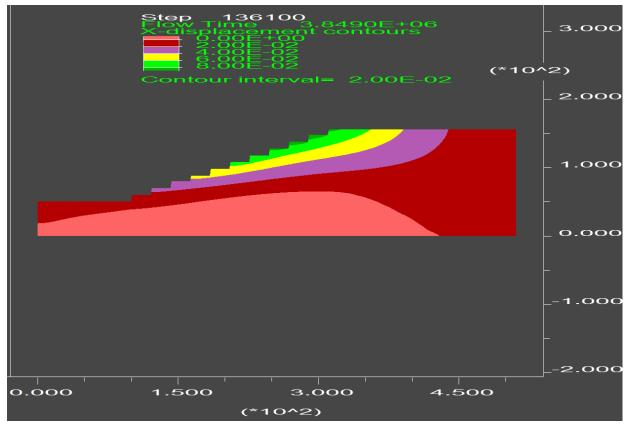
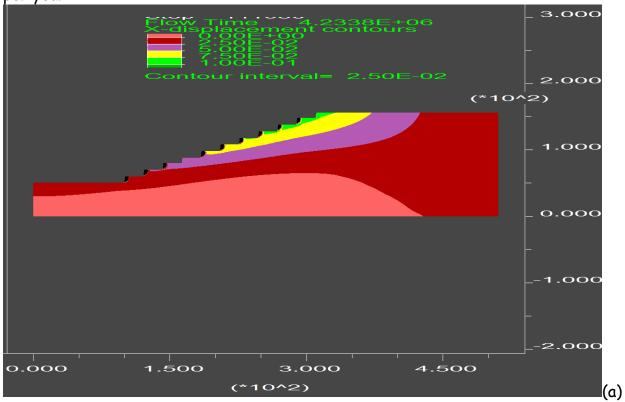
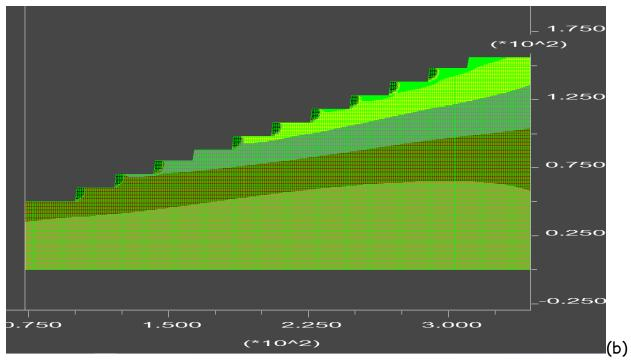
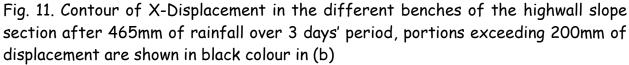


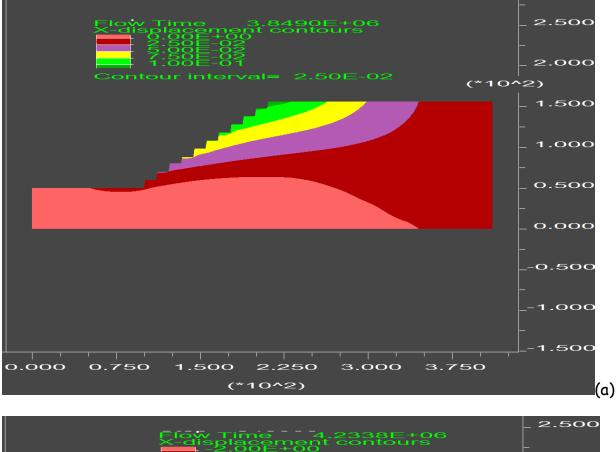
Fig. 10. Displacement contour of slope section after long term rain fall of 1549mm per year

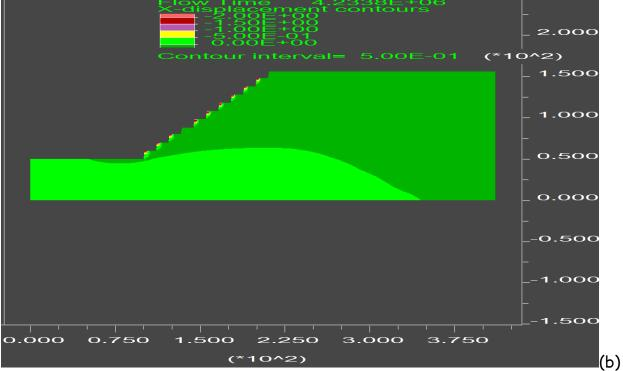






For the ultimate pit slope, the FoS of the slope remains almost the same, but the maximum horizontal displacement increases to 100mm for the long term precipitation of rain (Fig. 12a). For short-term heavy rain precipitation, the maximum displacement increases to 2m. The extent of bench slopes having more than 20cm of horizontal deformation is shown in Fig. 12b/c. Owing to large deformation, the solution for FoS did not converge.





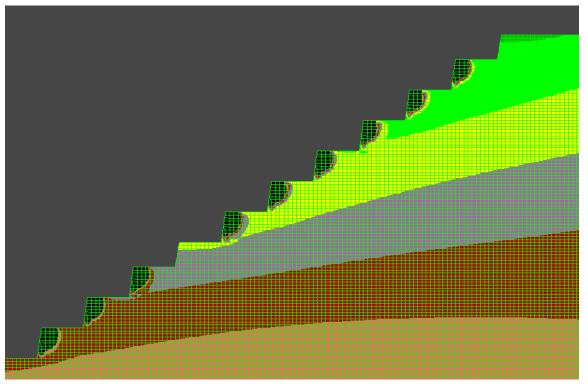


Fig. 12. Maximum horizontal displacement of ultimate pit slope after (a) long term average rain fall of 1549mm/yr, (b, c) short-term heavy rain fall of 465mm in three days

## 10.0 Assessment of Slope Instability Risk

The stability analysis of the various sections of open pit and dump slopes analysed in this study indicated that the planned slope sections have adequate stability with FoS of 1.59-3.42 for acceptable safety in the mine working. Hence, it has a low risk of long-term instability under dry conditions. A similar result is noted for long-term average rain fall as well. However, the slope structures are vulnerable to instability when exposed to short-term intensive rain fall. Hence, it is critically important to manage the inflow of rainwater inside the mine by adopting proper drainage and water diversion strategy to minimise the impact.

#### 11.0 Study of the Method of Working

At present, Umrangshu mine has deployed back-hoe shovels of 3.3 m<sup>3</sup> bucket capacity along with 40 tonne dumpers for removal of overburden and ore. The overburden is being excavated in a series of benches. Generally, the average bench height is maintained at 8.0- 10m. The hard overburden is loosened by drilling and blasting operations for their easy handling by backhoe excavators - dumper combination.

The wagon drill machine is deployed for drilling in the overburden and limestone benches for blasting purposes having a diameter of 115mm and a depth of up to 8-12m. The backhoe type excavators are deployed for excavation and removal of blasted material and loading it into tippers having maximum cutting height up to 10.8m and dumping height up to 7.2m from the ground level. Dumpers are deployed for the handling of overburden as well as mineral. Other auxiliary types of machinery like dozers, graders and water sprinklers are also deployed in the mine, wherein its maximum width is within 4m.

The details of the machines deployed in the mine are as follows:

Excavators (Backhoe, 3.3 m<sup>3</sup>) : Max. Cutting height - 10.8 m. Max. Dumping height - 7.2 m. Max. Digging depth - 6 m. Max. Width - 3.35 m.

Dumpers/Tipper's maximum loading height from ground level - 4 m. Max Width of Tippers -2.6 m.

Wagon drill machine maximum width - 1.5 m.

Diameter of drill hole-115 mm.

Depth of blast hole - 8 to 15 m.

Water sprinkler maximum width - 2.5 m

Maximum capacity of water carrying - 20000 litres

Maximum width of grader - 4 m.

Maximum width of Dozer - 2.5 m.

Method of working in the mechanised opencast mine

- (i) The total overburden and mineral are removed by Shovel-Dumper combination having the afore-mentioned specifications.
- (ii) As per the specification of backhoe excavators deployed in the mine, the maximum bench height should not be more than 10.8m.
- (iii) Consideration of all the three clauses for determination of the width of benches
  - Width of widest machine plus 2 meters, i.e, 4m + 2.0m = 6m
  - Three times the width of dumpers/tippers ply on the benches, i.e., 3 x
     2.6m = 7.8m
  - Not less than the height of benches.

In Umrangshu mine, the average bench height varies from 8-10m. Hence the width of the benches should not be less than 10m in general.

(iv)The height of benches in overburden consisting of alluvial soil, clay or other similar ground should not exceed 3.0 meters, and the width thereof should not be less than three times the width of dumpers/tippers ply on the benches, i.e., 3 × 2.6m = 7.8m

- (v) The average slope angle of the high wall benches in intact ground condition does not require any change. Hence, the prevailing angle may continue in future operations as well. However, no undercut should be permitted at any slope face.
- (vi)If there is any change in the specification of machinery deployed in the mine, the height and width of the bench should be evaluated accordingly.

### 12.0 Provision of Embankment

The ultimate depth of the mine is planned as 106m, which corresponds to RL of 236m while the HFL in the Umrangshu nallah is 242m. Hence, it is important to make provision for an embankment to isolate the working of the mine from the nallah so that any chance of mine inundation during seasonal increases in water level could be ruled out. The total length of the embankment between points X - X' is 162.35m (Fig. 13a) while its width along line YY] is 60m (Fig. 13b) and the maximum height is 8.63m.

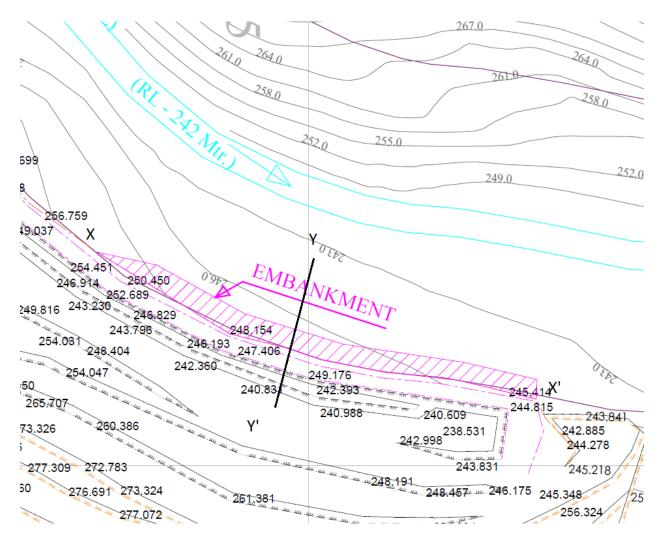
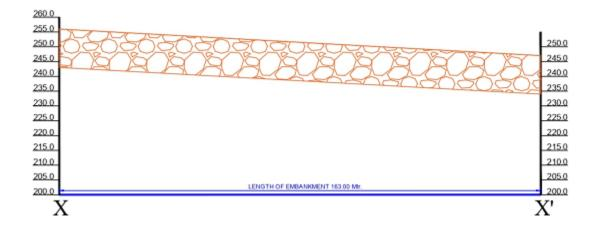


Fig. 13a Part plan of the mine plan showing location of the proposed embankment



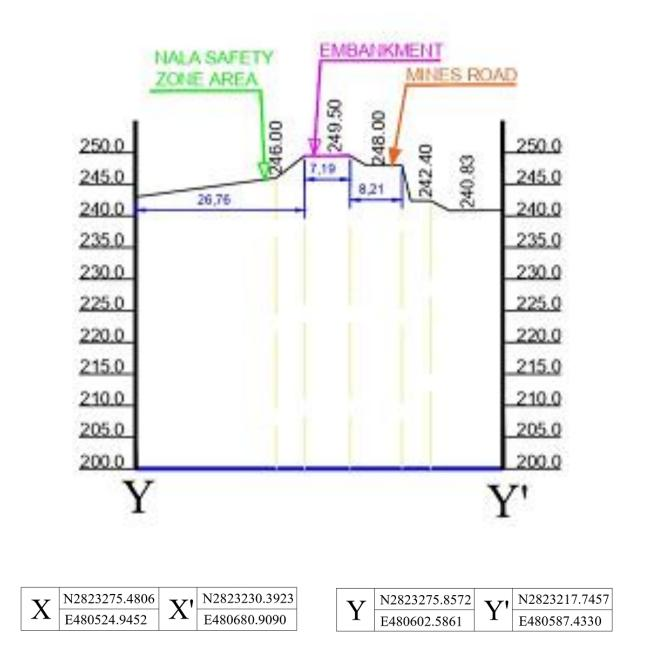


Fig. 13b. Cross section along the line YY' of the proposed embankment

### 13.0 Suitable Method of Slope Stability Monitoring

An open pit slope structure is to be designed in a way that geometry will guarantee the safety of the structure and minimal financial cost of excavation, minimising the rock mass volume which must be excavated. In contrast, a dump slope is to be designed for its optimal stability to ensure maximum accommodation of dump volume in the given area without compromising with a stable performance of the designed structure. In both conditions, selecting a proper factor of safety determines an optimum design of the slope. Sometimes, support and reinforcement methods may also have to be implemented to improve the rock mass strength and decrease the number of rockfalls. Despite that, failure may occur even in the most carefully designed and supported slope due to unknown geologic structures, unexpected weather patterns or a seismic shock. Therefore, it is essential to make provision for regular monitoring and examination of the slope so as to ensure quick detection of impending slope failure and reduce the associated risk of hazard.

Monitoring methods can be divided into four categories, as shown in Figure 14. A visual inspection is a primary method of slope monitoring. As a daily routine, the geotechnical engineer inspects the areas prone to slope failure, comparing the findings of the prior inspections with the last one to find visual slope changes and possible areas of instability. Mainly, the geotechnical engineer checks the slope's stability by inspecting the pit, access ways, high wall, low-walls. Not only the geotechnical engineer must do the inspection, but any other worker involved in the mine operations should also report changes in the slope face for its safe operation.

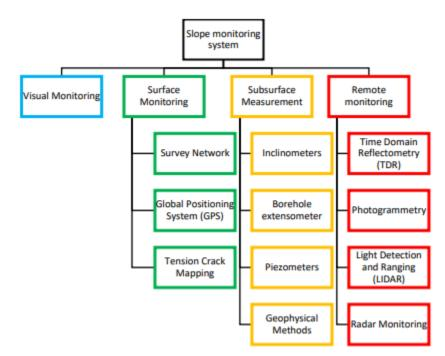


Fig. 14. Slope monitoring system

Surface monitoring includes all methods which can define surface changes of the monitor area, for example, position changes of reference points, cracks propagation and movement of Global Positioning System (GPS) antennas. The main techniques are surveying, GPS and crack monitoring. Using subsurface measurement techniques is possible to observe changes in rock conditions and parameters below the ground. It is possible to measure the type, size, and rate of the slope deformation, determine shear zones, and monitor groundwater conditions, rock electric characteristics or seismicity of the area. The main methods are inclinometers, borehole extensometers, piezometers, and geophysical methods. All remote monitoring methods observe slope movements from a certain distance. It does not require physical contact to track changes on a slope. It collects data by using advanced technology such as lasers, interferometry or photogrammetry. The most popular methods are Light Detection and Ranging (LIDAR), Interferometry of Synthetic

Aperture Radar (InSAR), Time Domain Reflectometry or Slope Stability Radar (SSR).

Recent studies have shown that it is possible to achieve almost 100% of meaningful prediction of high wall and dump slope failures by deploying a combination of Visual observation, prism-based surveying, instrument-based crack monitoring, laser profiling along with radar. Although radar alone has a 93% success rate in detecting slope failures, it can not be deployed to scan the whole area of the slope structure at a time. As the size of the mine grows both lateral as well as vertical, the effective coverage of the mine under the limit of the radar reduces. Hence, it is important to isolate more vulnerable areas from the relatively less failure-prone areas by an active deployment of conventional monitoring tools and deploy the radar more intensively to monitor only those areas where continuous monitoring with a significantly large frequency of data retrieval and analysis is the absolute requirement. It is advisable to seek a better utilisation of the radar by implementing a combination of conventional as well as to its full potential by a gradual replacement of the prevailing practice.

### 13.1 Suggested Slope Monitoring Approach for New Umrangshu mine

Although the openpit and dump slopes, as planned by the mine, are expected to behave as stable structures, localised short-term instability triggered by the unfavourable orientation of joint planes, undercutting and improper blasting needs to be properly monitored for timely and effective engineering intervention for the avoidance of the impending hazard.

A multi-layer slope monitoring approach is proposed for the safe operation of high wall and dump structures in the mine. The proposed appro1ach should be implemented

68

and maintained by a well-structured team of trained, competent persons for slope monitoring, as already notified in DGMS Tech. Circular Dated 02/2020.

### Layer 1. Visual monitoring

The Slope Monitoring/Strata Control Officer of the mine should form a team of trained, competent persons who will be assigned to undertake a visual inspection of part of the mine/the slope structure under his control at least once on a daily basis, most preferably after the scheduled tenure of blasting in the mine. These persons should also frame a communication chain with other workers of the mine who may be visiting the assigned part of the mine on a regular basis to obtain their feedback and supplement their own observations. Any counter-observation should be cross-checked by the Strata Control Officer himself on a random but regular basis.

### Layer 2. Laser Profiling

Regular profiling of all active and non-stabilised slope faces should be undertaken so that the mine has a precise database of slope deformation profiles, augmenting the understanding prevailing at layer -1. This profiling should be done on a regular basis so as to cover a particular zone of the slope at least once in fifteen days to delineate sensitive zones.

## Layer 3. Discontinuous monitoring using Prisms, Crack meters, Tilt meters, Piezometers, etc

Based on the outcome of Visual monitoring and laser profiling outputs, any perceived zone of slope instability should be put under active monitoring using Prism-based survey points or installing crack meters, tilt meters, or piezometers depending on their ease of accessibility, the convenience of monitoring etc. The data should be recorded at the same time period on a daily basis from all such installations.

### Layer 4. TDR based monitoring

TDRs should be deployed in those isolated locations of high wall slopes, which are important for continuous monitoring and real-time warning and alarm generation. A weekly review of the data should be made by the Slope monitoring officer for this purpose and the outcome of this study should be communicated to the higher official of the mine for their appraisal and appropriate decision-making. This approach will help in developing a more objective-oriented and focused monitoring program as the size of the mine grows to make its geo-mining condition more challenging for its safe operation.

### 13.2 Suggested Failure Prediction Methods

A monitoring system is used to predict the time to a failure. Data collected from slope monitoring can be presented as displacement or velocity versus time curves. After analysing those plots, it is possible to determine if there exists a trend or a trend change that can lead to slope failure. With this understanding, the data recorded by the mine should be analysed and interpreted following an SoP for meaningful decision-making in the planning and operation of mines on a day-to-day basis.

For progressive movements, the simplest method is to extrapolate the timedisplacement curve for the point(s) which is moving fastest to the point where the curve will be vertical or almost vertical (Figure 15a).

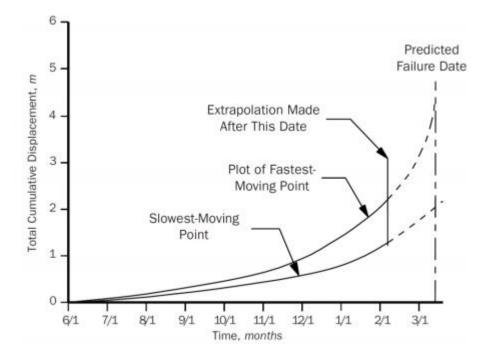


Fig. 15a. Plot of cumulative displacement against time for the fastest and slowest moving points (Kliche, 2011)

Broadbent & Zavodni (1982) established a similar method to estimate the number of days prior to a failure using the predicted velocity at the point of a collapse (Figure 15b). They noticed that:

$$\frac{Vmp}{Vq} = KVmp \tag{7}$$

Where: Vmp is the velocity at the mid-point in the progressive stage, Vo is the velocity at the onset-of-failure point, and K is a constant (mean value is estimated to 7.21, and range from 4.6 to 10.4) Equation for the straight-line fit log-normal chart has a form:

$$V = Ce^{St} \qquad \dots (8)$$

Where, V-velocity, e-base of the natural logarithm, C- constant, S- the slope of the line (in days-1), t - time (in days)

Assuming that Vo=C at the onset-of-failure equation (8) takes the form:

$$V = Vo \ e^{St} \qquad \dots (9)$$

Using Equations 1 and 3, it is possible to determine the velocity at failure point:  $Vcol = K^2 Vo$  ...(10)

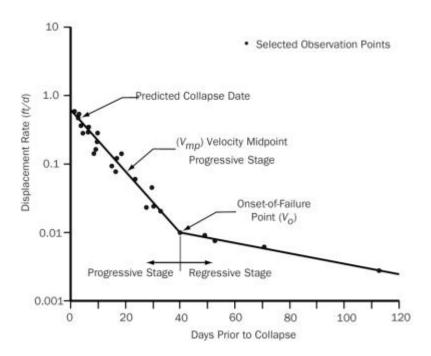


Fig. 15b. Broadbent and Zavodni (1982) failure prediction method

Another method is to use average velocity versus time graphs (Figure 15c). Velocities in the point of collapse point towards infinity. Velocities, as is presented on the graph, appear as surges, after which peaks settle down for a certain period of time. It is possible to misunderstand those surges as a point of collapse. However, it is possible to plot the velocity trend (dashed line), which can determine a point of collapse (Kliche, 2011).

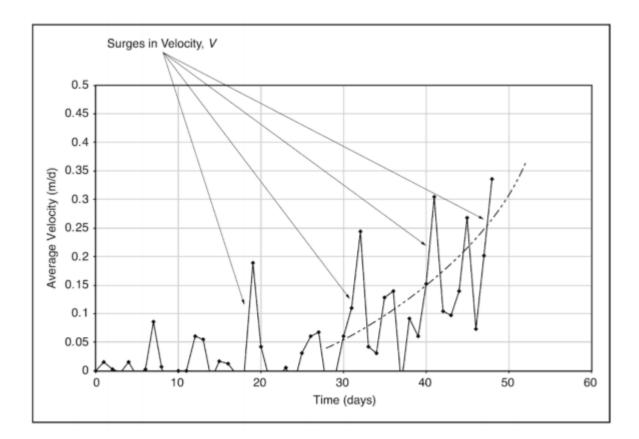


Fig. 15c. Average velocity against time graph

Fukuzono (1985) developed a better method for predicting the time of impending failure in slope structures. In this method, the inverse velocity is plotted against time (Fig. 15d). As a velocity increases towards infinity, inverse velocity values will point towards 0. It is possible to extrapolate the inverse velocities values as a straight line. Interception with the horizontal axis will give an expected time when the slope can collapse. Using Equation (11), Fukuzono obtained three curves (concave, convex and linear) which can be used for a collapse prediction.

$$1/V = [A(\alpha - 1)]^{1/(\alpha - 1)} * [t_f - t]^{1/(\alpha - 1)} ... (11)$$

Where A and a are constant,  $t_f$  is a time of failure.

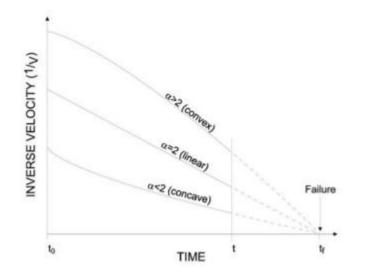


Fig. 15d. Inverse velocity against time relationship preceding slope failure

### 13.3 Critical Limit for Failure of Dump and Benches

Mines need to define slope movement rates that are necessary for safe operation and, in the worst case, decide about the closure of mining areas. Those movement rates are named threshold values. There are many factors that influence threshold values, such as monitoring system accuracy, knowledge about slope failure behaviour and mechanics, the possibility of implementing remedial measures and time required to install those measures, the time required for evacuation of people and equipment from a dangerous area, availability to access other mining faces.

Threshold values should be low enough to allow flexibility for the implementation of remedial measures at the right time, as well as to start monitoring dangerous areas as soon as possible changes in the slope behaviour. The threshold value should also include a safety margin in response to the slope behaviour uncertainty (Rose and Hungr, 2007). A threshold value is site-specific or even slope-specific because each slope has different rock mass parameters, unique geology, and geometry. Table 16 compiles some reference values observed in different geo-mining conditions.

Author	Threshold value	Description
Cruden and Masoumzadeh (1987)	6mm/hour	Initiation of acceleration stage
Martin (1993)	10-100mm/day	Progressive stage
Flores and Karzulovic	30mm/day	Cracks start to appear
(2001)	50mm/day	Potential instability if the movement continues
		for more than two weeks
Zavodni (2001)	<15mm/day	No failure expected within 48 hours
	<17mm/day	No failure expected within 24 hours
	>50mm/day	Collapse expected within 24 hours
	>100mm/day	Evacuate the mining area
Naismith and Wessels	2mm/day	Natural relaxation
(2005)	3.5mm/day	Alert warning level
	5mm/day	Alarm warning level
	10mm/day	Scram warning level
Little (2005)	10mm/2 hour	Red alarm
Osasan (2012)	12-48mm/day	The onset of failure in New Vaal Coal mine
	24mm/day	The onset of failure in Landau Coal mine
Saunders (2016)	48mm/day	Insufficient notification period
	24mm/day	Appropriate notification period prior to the
		collapse
Larsson (2018)	67mm/day	Evacuation of the area

Table 16. Displacement rates and threshold values in different case studies

Based on the experience of SSR-based slope stability monitoring and analysis conducted by IIT (BHU) in some highly mechanised mines, numerical modelling studies, and pertinent review of literature conducted in this study, TLV limits as given in Table 17 are recommended for Umrangshu mine.

Table 17. Recommended TLV limits

SI No.	Level	TLV
(i)	Alert level	5mm/day for three consecutive days
(ii)	Warning Level	10mm/day
(iii)	Danger Level	20mm/day
(iv)	Evacuation level	40mm/day

### 14.0 Conclusion and Recommendation

Based on the findings of the field visit, analysis of data provided by the mine and the numerical modelling study conducted in the laboratory, the following conclusions may be drawn in this project:

- (i) The laboratory testing results of limestone samples and overburden, as provided by the mine, are compiled in Table 5. The bulk density of the intact rock samples varies from 2460-2640 kg/m<sup>3</sup>, while the UCS of the specimens varies from 21.42 - 32.7 MPa. The tensile strength of the rock varies from 2.05 - 3.55 MPa.
- (ii) The cohesive strength of the rock varies from 6.19 8.58 MPa, while the shear strength varies from 9.3 - 17.8 MPa. The angle of internal friction varies from 30 - 36°. The Young's modulus of rock varies from 2.4 - 4.05 GPa while the Poisson's ratio ranges from 0.21 - 0.24. The shear modulus of the rock varies from 0.97 - 1.66 GPa.
- (iii) The laboratory study of the dump sample collected from the New Umrangshu mine shows an OMC of 16.3% with a maximum dry density (MDD) of 1.74t/m<sup>3</sup>. The cohesive strength and friction angle were 0.60MPa and 32°. The grain size analysis of the sample revealed 14% of clay, 36% of silt, 47% of sand and 3% of gravel as its representative constituent.
- (iv)The petrographic and mineralogical studies of the samples provided by the mine are given in Table 9. The Lower ferruginous limestone sample contained grey-coloured fine to medium-grained minerals, slightly hard in nature. Finegrained calcite was the major constituent. Fine to medium-grained groundmass consisted of micro and macro fossils. It also contained some amount of quartz, dolomite and opaque minerals.

- (v) The Upper ferruginous limestone sample contained fine to medium-grained, grey colour and slightly hard minerals. The fossils were also visible in the hand specimen. The sample contained fine-grained calcite. Fine to medium-grained groundmass consisted of micro and macro fossils. It also had some amount of quartz and dolomite. The opaque minerals were less in comparison to lower ferruginous limestone.
- (vi)The shaly limestone sample contained medium to coarse-grained, grey colour hard minerals. The sample contained fine-grained calcite. Fine to mediumgrained groundmass consisted of micro and macro fossils. It also included some amount of quartz and dolomite. The opaque minerals were more in comparison to samples of Lower and Upper ferruginous limestones.
- (vii) The sample of shaly Upper ferruginous limestone was medium to coarsegrained, grey in colour and hard. The fossils were also visible in the hand specimen. The sample contained fine-grained calcite. Fine to medium-grained groundmass consisted of micro and macro fossils. It also included some amount of quartz and dolomite. The opaque minerals were more in comparison to Lower and Upper ferruginous and shaly limestone samples.
- (viii) The sample of cement-grade limestone was fine-grained, whitish-grey in colour and hard in nature. The fossils were visible in the hand specimen. The sample contained calcite more dominantly. Fine to medium-grained groundmass consisted of micro and macro fossils. It also contained a small amount of dolomite, quartz and opaque minerals.
- (ix) The sample of 'rejects' was medium to fine-grained, grey in colour and hard in nature. The fossils were visible in the hand specimen. The sample contained calcite. Fine to medium-grained groundmass consisted of micro and

macro fossils. It also contained a small amount of dolomite, quartz and opaque minerals.

- (x) The 'Rejects red colour' sample was fine-grained, slightly brick in colour and hard in nature. It contained calcite along with dolomite, quartz and opaque minerals. The opaque minerals were more in comparison to dolomite and quartz. The fine-grained groundmass consisted of microfossils.
- (xi) The Cement Grade Limestone (Old Mine) sample was fine-grained, grey in colour and hard in nature. It contained calcite as the most dominating mineral. Dolomite, quartz and opaque minerals are also observed in small amounts. The fine-grained groundmass consisted of micro and macro fossils.
- (xii) The operating pit slope at a depth of 70 100 m and the ultimate pit slope as planned by the mine for the working depth of 70-100m have adequate stability with FoS of 2.06-3.42 for acceptable safety in the mine working. Hence, it has a low risk of long-term instability under dry conditions. A similar result is noted for long-term average rain fall as well. However, the slope structures are vulnerable to instability when exposed to short-term intensive rain fall. Hence, it is critically important to manage the inflow of rainwater inside the mine by adopting proper drainage and water diversion strategy to minimise the impact.
- (xiii) An embankment of 162 m length, 60 m width and 8.67 m height is proposed to provide a physical barrier and avoid inundation due to inadvertent ingress of water from the seasonal nallah to the open pit while approaching its ultimate depth.
- (xiv) The stability of the slope is extremely sensitive to undercutting at the
   toe of the benches and blast-induced ground vibration. Hence, suitable
   measures of controlled blasting need to be taken on a regular basis to ensure

that the ground vibration induced during blasting does not trigger instability of jointed rock blocks in the nearby benches due to the dynamic loading.

- (xv) The modelling study confirmed that the stability of the open pit slope is highly sensitive to short-term heavy rain fall. It is recommended to adopt all possible measures for proper management of rainwater to mitigate its adverse effect on the stability of the open pit slope in the mine.
- (xvi) As per the specification of HEMMs deployed in the mine, the maximum bench height should not be more than 10.8m. The width of the benches should not be less than 10m in general.
- (xvii) The optimal safe design of a 30m high dump slope can be achieved by maintaining the maximum slope angle not exceeding 50°. However, the base of the dump slope should be almost flat and free from any interface to ensure that the dump does not undergo failure along its base at any point in time.
- (xviii) Proper drainage arrangements should be provided along the periphery of the dump base to avoid any accumulation of rainwater.
- (xix) The short-term mining plan of the mine should ensure that the movement of the face is not aligned in the direction of the true dip of the major joint sets prevailing in a given patch of the mine. Adoption of better mining practices in terms of avoidance of undercut, effective control of blasting induced ground vibration and management of rain water are also required for the safe performance of operating and ultimate pit slopes in the mine.
- (xx) The instrumentation scheme as suggested in this study, should be implemented for monitoring the stability of dump and open-pit slopes in the mine. Special emphasis should be given to the targeted slope sections of the high wall and dump slopes for mitigating failure hazards.

- (xxi) The mine should arrange for trend analysis of the displacement data to obtain the displacement rate (mm/hour). A code of conduct/SoP should be developed by the mine for utilising the slope monitoring results for assessing the TLV and mitigating the risk of slope instability during the actual mining operation.
- (xxii) The mining operation should be so planned and executed that the geometry of the high wall and its individual benches suffer minimum deviation from their recommended design. Any significant deviation, particularly in terms of the slope angle, height and width of benches, should be rectified at the earliest possible opportunity.

### Acknowledgement

The project team would like to sincerely acknowledge the cooperation received from the mine management of the New Umransu mine, especially the General Manager, the Mine Manager and the mine Survetor for taking a keen interest in the timely completion of this study. The Safety and the Survey Officers of the mine took much pain in arranging all the data that were crucially important for ensuring the meaningful completion of this work. Finally, we would also like to express our sincere thanks to M/s Calcom Cement India Limited, a subsidiary of Dalmia Cement Bharat Limited, for allowing us to provide a meaningful solution to this live problem of the industry.

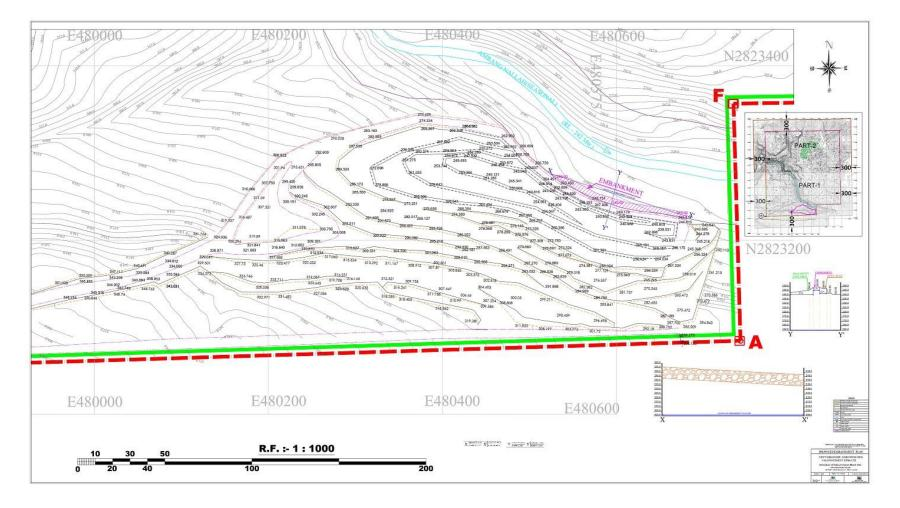
### Reference

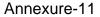
- Broadbent, C. D. & Zavodni, Z. M., 1982. Influence of rock structure on stability. Stability in Surface Mining. Denver: Society of Mining Engineers.
- 2. Charles A. Kliche, 2011. SME Mining Engineering Handbook, Chapter 8.3 Slope Stability. s.l.:Society for Mining, Metallurgy, and Exploration, Inc..
- Cruden, , D. M. & Masoumzadeh, S., 1987. Accelerating Creep of the Slopes of a Coal Mine.Journal of Rock Mechanics and Rock Engineering, Volume 20, pp. 123-135.
- DGMS Tech Circular, 2/2020, https://dgms.gov.in/writereaddata/UploadFile/dgms12aa.pdf
- 5. Flores , G. & Karzulovic, A., 2001. The Role of the Geo-technical Group in an Open Pit: Chuquicamata Mine, Chile. s.l., SME.
- Fukuzono, T., 1985. A new method for predicting the failure time of a slope. Tokyo, Japan Landslide Society. gisresources, 2018. [Online], Available at: http://www.gisresources.com/what-is-geodesy/
- 7. IIT BHU report. 2019. Scientific Study to Work Out Threshold Limit Value during Slope Stability Monitoring with Radars at Gevra Project
- 8. Larsson, M., Bergman, A., Malmgren, J. E. & Mwagalanyi, H., 2018. Radar for slope monitoring. s.l., Swedish Rock Engineering Association.
- Little, M., 2005. Slope monitoring strategy at Pprust open pit operation.
   Johannesburg, The South African Institute of Mining and Metallurgy.
- Martin, D. C., 1993. Time dependent deformation of rock slopes, London: University of London.
- 11. Osasan, K. S., 2012. Open-cast mine slope deformation and failure mechanism interpreted from slope radar monitoring, PhD Thesis. Johannesburg: s.n.`67

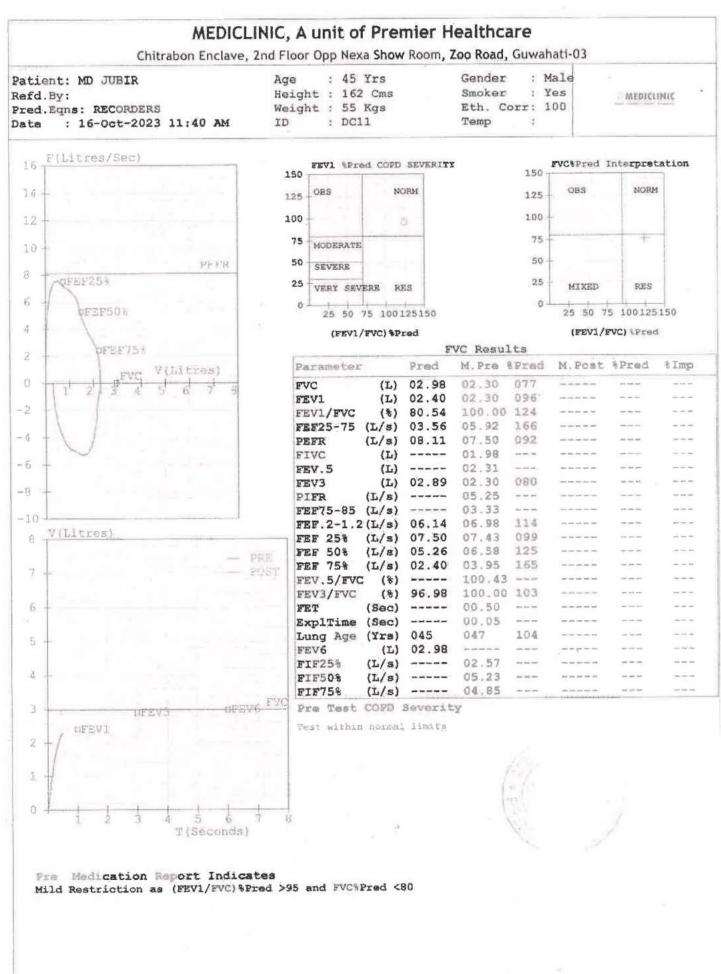
- 12. people.eng.unimelb.edu.au, 2018. people.eng.unimelb.edu.au. [Online]
- Rose, N. D. & Hungr, O., 2007. Forecasting potential rock slope failure in open pit mines using the inverse velocity method. International Journal of Rock Mechanics and Mining Sciences, Volume 44, p. 308-320.
- Saunders, P., Nicoll, S. & Christensen, C., 2016. Slope stability radar alarm threshold validation at Telfer gold mine. Perth, Australian Centre for Geomechanics.
- 15. Wessels, S. & Naismith, W., 2005. Management of a major slope failure at Nchanga open pit, Chingola, Zambia. Kitwe, The South African Institute of Mining and Metallurgy.
- 16. Zavodni, Z., 2000. Time-dependent movements of open-pit slopes. Littleton: Slope Stability in Surface Mining. <u>https://www.tib.eu/en/search/id/BLCP%3ACN043199286/Time-Dependent-Movements-of-Open-Pit-Slopes/</u>

### Annexure 1

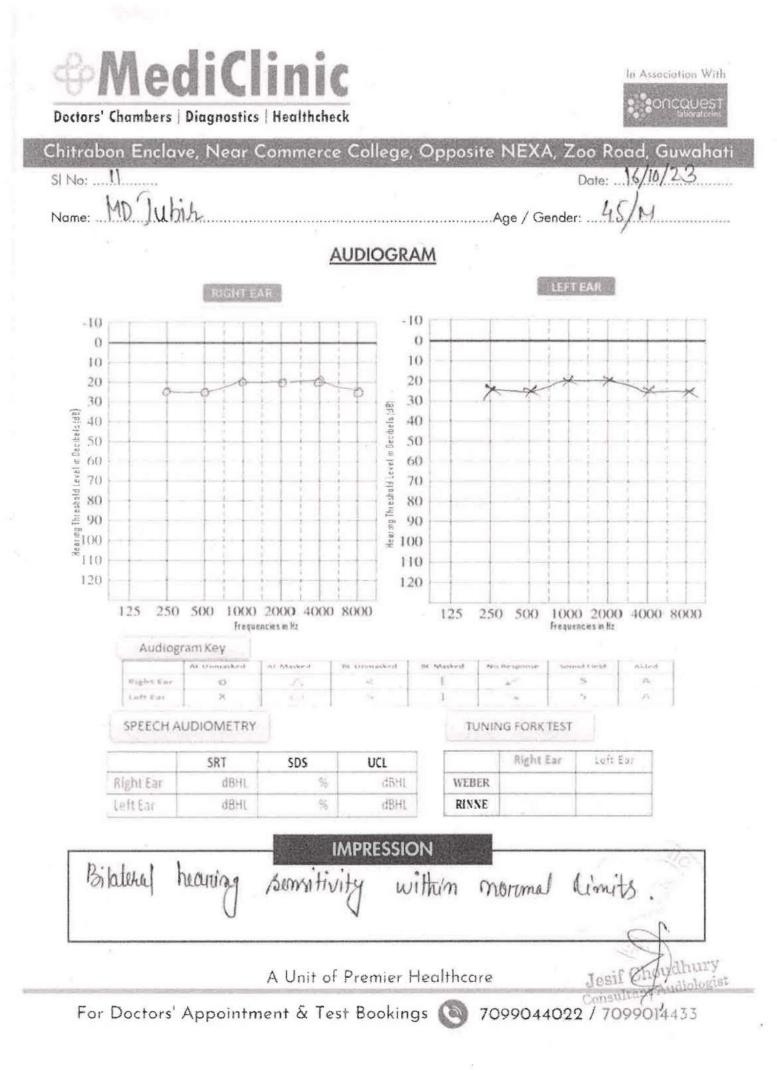
# Complete mine plan of the New Umrangshu mine, showing the location of current working and the proposed embankment







The contains of this report reputys plinical correlation before may obtained action.





**Diagnostic** Partner

Premier Healthcare

The control of the stand of the state of the second of the state of th

Chitrabon Enclave, Near Commerce College, Opposite Nexa, Zo	oo Road, Guwahati. Tel: 7099044022
---	------------------------------------

\*

(	(i)	
SI No:		
	Md.	Jubir
Name:		CINDIN -

Date: ..... 727 Age / Gender: ..

### EYE EXAMINATION REPORT

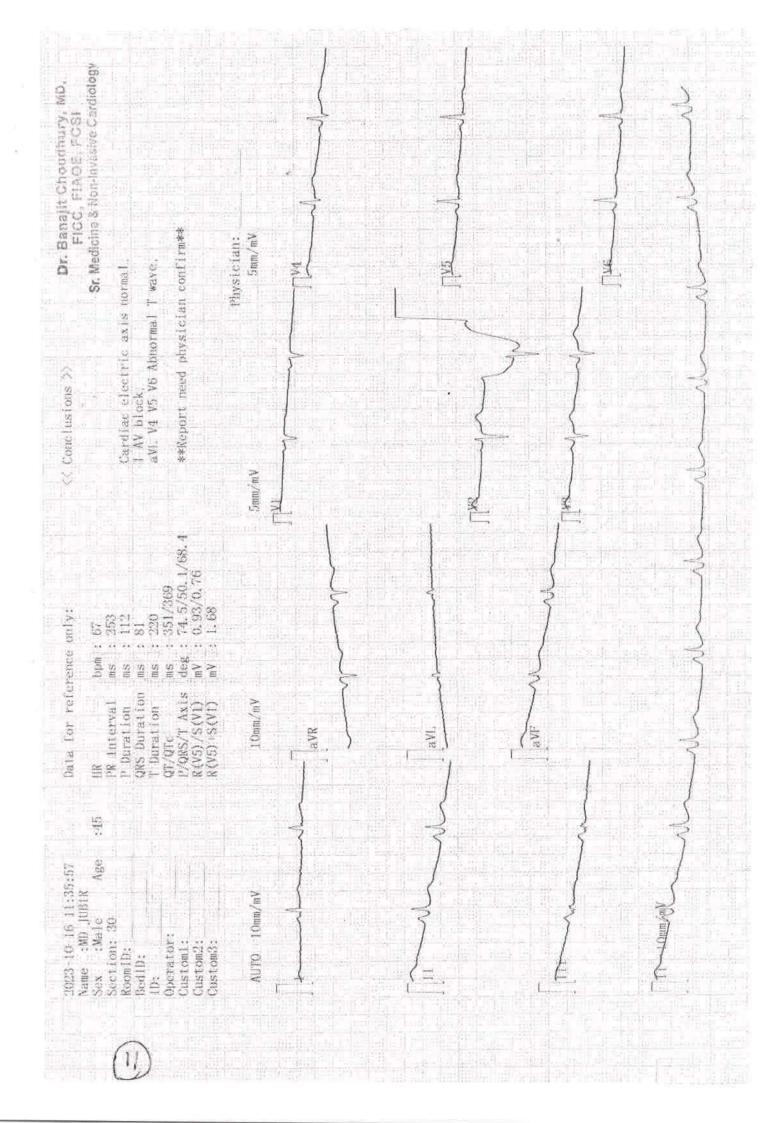
Vision Test:

	Near	Distance	Color
light	NE	6/6	Normal
Left	NS	6/6	Normal

Right Eye			Left Eye							
	SPH	CYL	AXIS	PRISM	V/A	SPH	CYL	AXIS	PRISM	VA
Distance										
Near										
Туре	Bif	ocal / F Vi	Progress sion / P	live / Sin Iano	gle	В	ifocal / P Vis	rogressiv ion / Pla	e / Single no	

Kuldip Mazumdar Consultant Ontometriet

FOR HOME BLOOD COLLECTION AND DOCTORS' APPOINTMENT, Call or WhatsApp 7099044022



# @MediClinic

Doctors' Chambers | Diagnostics | Healthcheck

Pathology Lab In Association With

## DIGITAL X-RAY I DENTAL OPG I MAMMOGRAPHY I ULTRASOUND I ECHOCARDIOGRAPHY I ECG I AUDIOMETRY I PFT

Report : Radiology

UHID	: 5581023115		
Name	: MD. JUBIR		
Age/Gender	: 45 Years / Male		
Address	1		
Ref. By	: Dr. Self,		
and the second sec			

### OPD ID Reg. Date/Time

Printing Date/Time

### : 629/1023

: 28-Oct-2023/11:34 AM : 30-Oct-2023/5:12 PM

### CHEST PA VIEW

### Clinical note :

Check up.

### Findings :

Lung fields do not reveal any active parenchymal lesion. Pleural angles are clear and domes of the diaphragm are of normal contour. Cardio-thoracic ratio is within normal limits. Hilar shadows are normal. Bony thorax is intact. Soft tissue shadows are normal.

#### Impression :

RADIOLOGICAL FEATURES ARE ESSENTIALLY WITHIN NORMAL LIMITS.

DR UPASANA SARMA MBBS. MD Consultant Radiologist

DR. SHANTANU KUMAR BARUA MBBS.DMRD(Dib) Consultant Radiologist

A Unit of Premier Healthcare Chitrabon Enclave, Near Commerce College, Opposite Nexa, Zoo Road, Guwahati W: www.mediclinicguwahati.com, E: customercare@mediclinicguwahati.com, Tel: 7099044022 / 7099014433



Name	: Mr.MD. ZUBIR	Centre Details	:MEDICLINI	C C/O PREMIER HEALTHCARE			
Age	: 45 Yrs Sex: Male	Accession.ID	:GUW2310170073				
Collection Date	: 18/Oct/2023 11:41AM	Referred By	:SELF				
Received Date : 18/Oct/2023 12:20PM Registration Date : 17/Oct/2023		Report Date	:19/Oct/202	3 03:50PM			
		Ref. No./TRF No.	:/				
DEPARTMENT OF CLINICAL PATHOLOGY							
est Name		Result	Unit	Bio. Ref. Range			
5							
Irine Examination	n (Routine)						
Physical Examination	ation						
Volume Visual Examination		25.00	mL				
Colour Visual Examination		PALE YELLOW		PALE YELLOW			
Appearance Visual Examination		CLEAR		CLEAR			
pH Urine Double indicators test		6.0		4.6-8.0			
Specific Gravity Strip Test		1.015		1.001-1.030			
Chemical Examin	nation						
Blood Strip Test		NIL		NEGATIVE			
Urine Protein Strip Test		NIL		NIL			
Urine Glucose Strip Test		NIL		NIL			
Bilirubin Dichlorobenzene diazonium	reaction	NEGATIVE		NIL			
Microscopic Exa	mination						
Red Blood Cells Microscopic Examination		NIL	/HPF	NIL			
Pus Cells (WBC) Microscopic Examination		2-3	/HPF	0-5			



Lillon de

Dr. Bidhan Ch. Das M.D. Pathology Reg. No. -20667

Verify this report by scanning the QR code on top. In case of any discrepancy please report to +0124 665 0000 This sample is processed at **Oncquest Laboratories Ltd.; Chitra Bon Enclave, Near Commerce College, RGB Road, Guwahati** 

Page 5 of 10



### • ONCQUEST laboratories

Name: Mr.MD. ZUBIRAge: 45 YrsSex: MaleCollection Date: 18/Oct/2023 11:41AM	Centre Details Accession.ID Referred By	:MEDICLINIC C/O PREMIER HEALTHCARE :GUW2310170073 :SELF					
Received Date : 18/Oct/2023 12:19PM	Report Date	:19/Oct/2023 12:32PM					
Registration Date : 17/Oct/2023	Ref. No./TRF No.	:/					
DEPARTMENT OF BIOCHEMISTRY AND IMMUNOASSAY							
est Name	Result	Unit	Bio. Ref. Range				
ipid Profile (Basic) erum							
Total Cholesterol Spectrophotometry	181	mg/dL	140-250				
Triglycerides Spectrophotometry	235	mg/dL	35.00-170.00				
HDL Cholesterol Spectrophotometry	46	mg/dL	Moderate risk: 35-55 mg/dl High risk: < 35 mg/dl				
LDL Cholesterol Colculated	88	mg/dL	Optimal:<100 Borderline high:130-160 High:161-190 Very high:>_190				
VLDL Cholesterol Calculated	47	mg/dL	30-70				
Total / HDL Cholesterol Ratio Calculated	3.93		Low risk:3.3-4.4 Average risk 4.4-7.1 Moderate risk 7.1-11.0 High risk >11.0				
Non HDL Cholesterol Calculated	135	mg/dl	Adult Optimal <130 Above optimal 130-159 Borderline High 160-189 High 190-219 Very High >=220				
LDL / HDL Cholesterol Ratio	2	()	0-4				



Dr. Bidhan Ch. Das M.D. Pathology Reg. No. -20667

Verify this report by scanning the QR code on top. In case of any discrepancy please report to +0124 665 0000 This sample is processed at **Oncquest Laboratories Ltd.; Chitra Bon Enclave, Near Commerce College, RGB Road, Guwahati** 

Page 1 of 10